DEPARTMENTAL REPORTS

FEBRUARY 2019 MONTHLY REPORTS

The following monthly reports are attached:

Building Permit Activity Report
Property Maintenance Inspection Report
Zoning Clearances Issued
Environmental Services Report
Delinquent Meals and Lodging Tax
Business License
Parks and Recreation
City Clips
Utility Outage Report
Water System Chlorination Report
Department of Environmental Quality Report
Franklin Municipal Airport

BUILDING PERMIT REPORT FOR THE MONTH ENDING: 02/28/2019

Printed: 3/19/2019 7:42 pm

Page 1 of 4

RESTI	DENTIAL	CONSTR	UCTION
	/LIN LAME	CONSIN	OCILOI

NEW SINGLE FAMILY

Owner/Address	Description/Parcel ID	Estimated Value
BATISTE. EARL H.	MODULAR HOUSING	150,000
36123 BROADWATER ROAD 23866	TP 15-54	
PARRISH, DALTON AND DANIELLE	NEW SINGLE FAMILY	172,438
13152 WAKEFIELD ROAD 23878	TP 20-30	
WIDMEYER, FRANCIS D.	MOBILE HOME	34,995
33005 SCHOOLHOUSE ROAD 23851	106-2-4	*
TOTAL NEW SINGLE FAM CONSTRUCTION:	3	357,433
RESIDENTIAL ADDITIONS		· · · · · · · · · · · · · · · · · · ·
Owner/Address	Description/Parcel ID	Estimated Value
DONNELL, ARLENE & MERVIN	RESIDENTIAL ADDITION	10,000
11467 TUCKER SWAMP ROAD 23898	25-28	
ORTON, RONALD & LILLIAN	RESIDENTIAL ADDITION	2,900
1001 CLAY STREET 23851	88-32-12	ž
RIDLEY, LARRY	RESIDENTIAL ADDITION	25,000
22307 THOMASTON ROAD 23874	TP 102-A-2-117&102-A-2-138	
TOTAL RESIDENTAL ADDITIONS:	3	37,900
RESIDENTIAL RENOVATIONS		
Owner/Address	Description/Parcel ID	Estimated Value
HASENEI, BERNICE 220 CARRIE DRIVE 23851	RESIDENTIAL	20,000
MCLEMORE, GREGORY 204 MADISON ST 23851	RESIDENTIAL	37,830
RHODES, WILLIAM	RESIDENTIAL RENOVATIONS	9,000
37518 SEACOCK CHAPEL ROAD 23898	25-12-2	
CHARIF, RACHID	RESIDENTIAL RENOVATIONS	700
5063 HICKSFORD ROAD 23847	66-1-3	
TAYLOR, ROWLAND 147 BEECHWOOD DRIVE 23851	RESIDENTIAL RENOVATIONS	17,000
FAISON, SUSAN	RESIDENTIAL RENOVATIONS	8,000
30214 SYCAMORE AVENUE 23851	47A2-1-136B	•
WYCHE, RONALD	RESIDENTIAL	58,400
212 ROOSEVELT ST 23851		*************************************

Franklin-Southampton Printed: 3/19/2019 7:42 pm BUILDING PERMIT REPORT FOR THE MONTH ENDING: 02/28/2019 Page 2 of 4

TOTAL ALL RESIDENTAL CONSTRUCTION: 13 546,263

OTHER BUILDING PERMITS Owner/Address	Description/Parcel ID		Estimated Value
MORRIS, SETH M. 22176 MEDICINE SPRINGS ROAD 23837	GARAGE/CARPORT		15,000
BRADSHAW DARYL 22401 HARVEST DRIVE 23851	GARAGE/CARPORT		37,350
HILL, DARRELL III 20047 HARRIS ROAD 23851	GARAGE/CARPORT		9,998
JENKINS, EVELYN 20317 GOVERNOR DARDEN ROAD 23837	GARAGE/CARPORT		14,000
VINSON, CLAUDE 17401 BLACKCREEK ROAD 23898	GARAGE/CARPORT		10,000
WIGGS, KATHY 32447 BURNT REED ROAD 23827	SOLAR MOUNT		25,857
WILLIAMS, JAMES 1112 SOUTH ST 23851	GARAGE/CARPORT		1,500
TOTALS:	7		113,705
DEMOLITION PERMIT			
Owner/Address	Description/Parcel ID		Estimated Value
ELMS FOUNDATION 717 CLAY STREET 23851	DEMOLITION		5,000
TOTALS:	1		5,000
LAND DISTURBANCE PERMITS			
Owner/Address	Description/Parcel ID		Estimated Value
DOMINION ENERGY-SOUTHAMPTON POWER 30134 GENERAL THOMAS HWY 23851	E&S/AGREE IN LIEU		1
TOTALS:	1		1
TOTAL # OF BUILDING PERMITS / VALUE:		22	664,969
CERTIFICATES OF OCCUPANCY			
DATE ISSUED ADDRESS		TYP	
NO C/O's ISSUED			

ranklin-Southampton BUILDING PERMIT REPOR	T FOR THE	MONTH ENDI		(A)	19 7:42 pm Page 3 of 4
TOTAL PERMIT & INSPECT	TION FEES	GENERATED:	7	,681.10	
TOTAL OTHER REVENUE G	ENERATED	:	3	2,212.00	
STATE SURCHARGE COLLE	CTED: GEN	ERATED:		108.70	
TOTAL REVENUE GENERAT	TED:		10	,001.80	
OTHER PERMITS ISSUED:					
YPE	RES	СОММ	FEES	VALUE	
LECTRICAL PERMIT	11	5	1,015.00	44,864	
IECHANICAL PERMIT	14	4	2,930.00	270,242	
LUMBING PERMIT	4	1	375.00	16,900	
ONING PERMIT	7	1	200.00	32	
OTALS:	36	11	4,520.00	332,038	
ROJECT CODE RECAP	#	OF DEDMITS	ECT VALUE	•	EEEC
ERMITS BY TYPE	#	OF PERMITS	EST VALUE		FEES
ESIDENTIAL ADDITION		1	10,000		100.00
EMOLITION		1	5,000		25.00
&S/AGREE IN LIEU		1	1	-/-	0.00
LECTRICAL PERMITS		16	44,864		1015.00
IRE ALARM		1	6,557		0.00
ARAGE/CARPORT		6	87,848		815.00
ECHANICAL PERMIT		18	270,242		2930.00
ODULAR HOUSING		1	150,000		185.00
OBILE HOME		1	34,995		145.00
EW SINGLE FAMILY DWE	LLING	1	172,438		235.00
LUMBING PERMITS		5	16,900		375.00
ESIDENTIAL ADDITION		2	27,900		275.00
ESIDENTIAL REPAIR-BU		3	116,230		135.00
ESIDENTIAL RENOVATIO	INS	4	34,700		525.00
OLAR MOUNT		1	25,857		225.00
ONING CLEARANCE		16	112		400.00
OTALS		78	1,003,644	<u> </u>	7385.00
PERMITS BY AREA			# OF PERMITS	FCTTLA	TED WALLE
ESCRIPTION COUNTY			# OF PERMITS 54	E211W	724,996
RANKLIN (ALL)			17		265,622
IOLLIKNOL			1		500
OTALS			72		991,118
NSPECTIONS BY TYPE					
PERMIT TYPE		Ξ.	# OF INSPECTIONS	RES	СОММ
BUILDING PERMIT		-	56	48	8
LECTRICAL PERMIT			32	26	6
ROSION CONTROL PERM	IT		47	0	47
MECHANICAL PERMIT			17	15	2
LUMBING PERMIT			12	10	2

Franklin-Soutnampton	Printed: 3/19/2019 7:42 p			
BUILDING PERMIT REPORT FOR THE MONTH E		Page 4 of 4		
INSPECTIONS BY TYPE - CONTINUED	# OF PERMITS			
SIGN PERMIT	1	0	1	
TOTALS	165	99	66	
CODE ENFORCEMENT	67			
TOTALS	232			

Franklin-Southampton

PERMITS FINALED FROM: 2/01/2019 TO 2/28/2019

Printed: 3/12/2019 11:12 am Page 1 of 2

ALL PERMITS

t Finaled	Permit #	Address	Description	Job Value
/L Fillaleu	reillit #	Map #	Description	Job Value
2/05/2019	L-17-000239	20515 GENERAL THOMAS HIGHWAY	Installation of the access road to	137,000
_,00,1015		ot in record	2.136116161161616166655166616	207,000
2/05/2019	L-17-000489	33288 BURNT REED ROAD BOYKINS	CONSTRUCTION OF A SOLAR	733,175
	No	ot in record		
2/08/2019	E-18-000025	611 PACE ST 23851	ELECTRICAL UPGRADE	1,950
		TP 122-62-5		_
2/08/2019	B-18-000258	32477 SANDY CREEK DR 23851	CONSTRUCT 2084 SQ. FT.	135,000
		TP 63B-1-20		175 10000000
2/08/2019	E-18-000316	32477 SANDY CREEK DR 23851	ELECTRICAL INSTALLATION	2,000
2/22/22/2	D 40 000047	TP 63B-1-20	OLIMATAL THOTAL ATTOM	2 500
2/08/2019	P-18-000317	32477 SANDY CREEK DR 23851 TP 63B-1-20	PLUMBING INSTALLATION	3,500
2/08/2019	M-18-000318	32477 SANDY CREEK DR 23851	MECHANICAL INSTALLATION	3,000
2/00/2019	W-10-000310	TP 63B-1-20	MECHANICAL INSTALLATION	3,000
2/01/2019	M-18-000596	19117 BLACKCREEK ROAD 23851	MECHANICAL INSTALLATION	850
2/01/2013	14 25 000550	46-65A	Propression and Presentation	
2/12/2019	S-18-000932	1370 ARMORY DRIVE	SIGN INSTALLATION	5,294
		ot in record		ವಾಕಿಸಾಸ್ ವೆ
2/08/2019	M-18-000962	1401 NORTH HIGH STREET 23851	MECHANICAL INSTALLATION	48,943
	No	ot in record		
2/25/2019	B-18-001041	35312 AMANDA LOOP 23866	SET -UP OF A MODULAR HOME	203,650
		15A4-1-13		*
2/25/2019	E-18-001042	35312 AMANDA LOOP 23866	ELECTRICAL INSTALLATION	1,200
V41 854		15A4-1-13		
2/25/2019	P-18-001043	35312 AMANDA LOOP 23866	PLUMBING INSTALLATION	1,000
		15A4-1-13		E 90 00 80904049
2/25/2019	M-18-001044	35312 AMANDA LOOP 23866	MECHANICAL INSTALLATION	1,000
		15A4-1-13		National Control
2/14/2019	P-18-001047	32329 SEACOCK CHAPEL ROAD 23866	PLUMBING INSTALLATION	3,500
		23-16		44.550
2/19/2019	B-18-001053	21405 SEDLEY ROAD 23851	CONSTRUCT A 24 X 31 METAL	11,650
2/42/2040	B-18-001077	62B-1-2 76 19-B 23837	INSTALL 21' X 36' 12 GUAGE	4,617
2/12/2019	P-19-0010//	76 19-6 23637 TP 76-19B	INSTALL 21 A 30 12 GUAGE	4,617
2/07/2019	E-18-001177	34023 MILLFIELD ROAD 23866	ELECTRICAL INSTALLATION	22,000
2,07,2023	L 10 0011//	2-3-8B	ELECTRONE INCINEERING	22,000
2/11/2019	B-18-001206	21609 COBB POND DRIVE 23837	CONSTRUCT A 32 X 32 DETACHED	37,760
_,,		59-26A		
2/08/2019	Z-18-001233	28310 DELAWARE ROAD 23851	ZONING CLEARANCE	1
8 8		92-39K		
2/19/2019	E-19-000059	2000 SOUTH STREET 23851	ELECTRICAL INSTALLATION	3,400
20		137-080-6-2		
2/06/2019	E-19-000061	1212 NORTH HIGH STREET	ELECTRICAL REPLACEMENT	3,500
	N	ot in record	10.11	
2/05/2019	E-19-000065	22151 HARVEST DRIVE 23851	TEMPORARY POLE	1
and and the	1, can	62C-1-78		
2/14/2019	B-19-000073	507 WEST 3RD AVENUE 23851	ENCAPSULATION OF	16,000
		ot in record		
7/44/7040	M-19-000076	18321 DARDEN SCOUT ROAD 23837	MECHANICAL INSTALLATION	6,131
2/14/2019		46 4 4		
	M-19-000078	46-1-2 200 ROBINHOOD ROAD 23851	MECHANICAL INSTALLATION	10,175

Printed: 3/12/2019 11:12 am

PERMITS ISSUED FROM: 2/01/2019 TO 2/28/2019

Page 2 of 2

Permit#/	Dt	Issued Property Address	Description	Fee	Job Value	
Contractor		Owner Name	Parcel ID#			
2/19/2019	B-19-000080	25142 OAK TRAIL 23837	REMOVE EXISTING HANDRAILS		3,460	
		60A-14-4	*			
2/11/2019	E-19-000082	28310 DELAWARE ROAD TP 92-39K	ELECTRICAL INSTALLATION		5,800	
2/01/2019	E-19-000090	33373 SEACOCK CHAPEL ROAD 23866 23-20B	ELECTRICAL INSTALLATION		200	
2/07/2019	E-19-000104	23179 STORY STATION ROAD 23837 76-7-2	ELECTRICAL INSTALLATION		1,500	
2/15/2019	E-19-000109	507 WEST 3RD AVENUE 23851 ot in record	ELECTRICAL INSTALLATION		890	
2/08/2019	E-19-000115	408 BOGART STREET 23851	ELECTRICAL INSTALLATION		1,200	
2/45/2010			FI FOTRICAL TRICTAL LATION		2.000	
2/15/2019	E-19-000128	32008 NORTH MAIN STREET 23827 112A-6-D-37	ELECTRICAL INSTALLATION		2,000	
2/19/2019	Z-19-000143	13152 WAKEFIELD ROAD TP 20-30	ZONING APPROVAL		1	

TOTAL # OF PERMITS: 34 TOTAL VALUE: 1,411,348

Printed: 3/12/2019 11:13 am

ALL PERMITS FOR SOUTHAMPTON COUNTY

ries I sixti	213 1010001	THAPIT TOR COURT		
Dt Finaled	Permit #	Address	Description	Job Value
		Map #	a a	
2/05/2019	L-17-000239	20515 GENERAL THOMAS HIGHWAY	Installation of the access road to	137,000
	2007	ot in record		
2/08/2019	B-18-000258	32477 SANDY CREEK DR 23851	CONSTRUCT 2084 SQ. FT.	135,000
		TP 63B-1-20		
2/08/2019	E-18-000316	32477 SANDY CREEK DR 23851	ELECTRICAL INSTALLATION	2,000
		TP 63B-1-20		
2/08/2019	P-18-000317	32477 SANDY CREEK DR 23851	PLUMBING INSTALLATION	3,500
8		TP 63B-1-20		
2/08/2019	M-18-000318	32477 SANDY CREEK DR 23851	MECHANICAL INSTALLATION	3,000
		TP 63B-1-20		
2/01/2019	M-18-000596	19117 BLACKCREEK ROAD 23851	MECHANICAL INSTALLATION	850
		46-65A		
2/25/2019	B-18-001041	35312 AMANDA LOOP 23866	SET -UP OF A MODULAR HOME	203,650
		15A4-1-13		
2/25/2019	E-18-001042	35312 AMANDA LOOP 23866	ELECTRICAL INSTALLATION	1,200
		15A4-1-13		
2/25/2019	P-18-001043	35312 AMANDA LOOP 23866	PLUMBING INSTALLATION	1,000
		15A4-1-13		
2/25/2019	M-18-001044	35312 AMANDA LOOP 23866	MECHANICAL INSTALLATION	1,000
3000 0000000	(1970) 22	15A4-1-13		
2/14/2019	P-18-001047	32329 SEACOCK CHAPEL ROAD 23866	PLUMBING INSTALLATION	3,500
		23-16		
2/19/2019	B-18-001053	21405 SEDLEY ROAD 23851	CONSTRUCT A 24 X 31 METAL	11,650
77		62B-1-2		
2/12/2019	B-18-001077	76 19-B 23837	INSTALL 21' X 36' 12 GUAGE	4,617
1		TP 76-19B		
2/07/2019	E-18-001177	34023 MILLFIELD ROAD 23866	ELECTRICAL INSTALLATION	22,000
,		2-3-8B		
2/11/2019	B-18-001206	21609 COBB POND DRIVE 23837	CONSTRUCT A 32 X 32 DETACHED	37,760
1 1 1 1 1 1 1 1 1 1 1 1 1 1 1 1 1 1 1		59-26A		
2/08/2019	Z-18-001233	28310 DELAWARE ROAD 23851	ZONING CLEARANCE	1
		92-39K		
2/05/2019	E-19-000065	22151 HARVEST DRIVE 23851	TEMPORARY POLE	1
		62C-1-78		
2/14/2019	M-19-000076	18321 DARDEN SCOUT ROAD 23837	MECHANICAL INSTALLATION	6,131
		46-1-2		
2/19/2019	B-19-000080	25142 OAK TRAIL 23837	REMOVE EXISTING HANDRAILS	3,460
		60A-14-4		
2/11/2019	E-19-000082	28310 DELAWARE ROAD	ELECTRICAL INSTALLATION	5,800
		TP 92-39K		
2/01/2019	E-19-000090	33373 SEACOCK CHAPEL ROAD 23866	ELECTRICAL INSTALLATION	200
		23-20В		
2/07/2019	E-19-000104	23179 STORY STATION ROAD 23837	ELECTRICAL INSTALLATION	1,500
		76-7-2		
2/15/2019	E-19-000128	32008 NORTH MAIN STREET 23827	ELECTRICAL INSTALLATION	2,000
		112A-6-D-37		and the second s
2/19/2019	Z-19-000143	13152 WAKEFIELD ROAD	ZONING APPROVAL	1
		TP 20-30		

TOTAL # OF PERMITS: 24 TOTAL VALUE: 586,821 PERMITS FINALED FROM: 2/01/2019 TO 2/28/2019

Page 1 of 1

Printed: 3/12/2019 11:23 am

ALL PERMITS FOR FRANKLIN (ALL)

Dt Finaled	Permit #	Address	Description	Job Value
		Map #		
2/08/2019	E-18-000025	611 PACE ST 23851	ELECTRICAL UPGRADE	1,950
		TP 122-62-5		
2/12/2019	S-18-000932	1370 ARMORY DRIVE	SIGN INSTALLATION	5,294
	Not	in record		
2/08/2019	M-18-000962	1401 NORTH HIGH STREET 23851	MECHANICAL INSTALLATION	48,943
	Not	in record		
2/19/2019	E-19-000059	2000 SOUTH STREET 23851	ELECTRICAL INSTALLATION	3,400
		137-080-6-2		
2/06/2019	E-19-000061	1212 NORTH HIGH STREET	ELECTRICAL REPLACEMENT	3,500
	Not	in record		
2/14/2019	B-19-000073	507 WEST 3RD AVENUE 23851	ENCAPSULATION OF	16,000
	Not	t in record		
2/08/2019	M-19-000078	200 ROBINHOOD ROAD 23851	MECHANICAL INSTALLATION	10,175
	Not	t in record		
2/15/2019	E-19-000109	507 WEST 3RD AVENUE 23851	ELECTRICAL INSTALLATION	890
	Not	t in record		
2/08/2019	E-19-000115	408 BOGART STREET 23851	ELECTRICAL INSTALLATION	1,200
	No	t in record		

TOTAL # OF PERMITS: 9 TOTAL VALUE: 91,352

	Α	В	С	D	E	F	G	Н	I	J
1	ZONING	CLEAREN	ICES REVI	EWED A	ND ISSUED 2	019 (County)		14		
2				3_5//						
3		Retail / Business	New SFD	New Comm	Additions /Alts Commercial	Additions /Alts Residential	Home Occp.	Accessory Structures (signs, fences, pools, decks, etc.)	Tents, Promotional Displays, Other	Totals
	January		2	1		6	3		12	
_	February		3			3	2	6	14	
6	March									
7	April									
8	May									
9	June									
10	July									
	August									
_	September									
	October									
	November									
	December									
16	Totals		5	1		9	5	6	26	

	Α	В	С	D	E	F	G	Н	1	J
1	ZONING	CLEAREN	ICES R	REVIEWED	AND ISSUED 2019	9 (CITY)				
2										
3		Retail / Business	New	New Comm	Additions /Alts Commercial	Additions /Alts Residential	Home Occp.	Accessory Structures (signs, fences, pools, decks, etc.)	Tents, Promotional Displays, Other	Totals
	January			1	5	4	1			11
5	February			1	4	1	3	1		10
6	March				7					
7	April									**
8	Мау									
9	June				**					
10	July									
11	August									
12	September									
13	October									
14	November									
15	December									
16	Totals			2	9	5	4	1		21

- 4

Date: 3/18/2019 11:21 am

CODE ENFORCEMENT INSPECTIONS COMPLETED FROM: 2/01/2019 to 2/28/2019

Page 1 of 7

DATE INSP	RECORD/INSP	INSP TYPE	RESULTS	INSPECTOR	OWNER
					PROPERTY ADDRESS
2/01/2019	X-005476-002	PM01	V	DB	JACQUELINE P & DENNIS TUCKER
					112 PAGE ST

In-Operative Vehicle In-Operative Vehicle RECREATIONA VEHICLE PARKED IN FRONT YARD.

NO RV ON SIDTE AT THIS ADDRESS.

112 PAGE STREET HAS SMALL PULL BEHIND CAMPER IN DRIVE WAY.

WILL DO FOLLOW UP 2/1/2019. WILL TALK WITH OWNER ABOUT MOVING TO SIDE OR REAR YARD AFTER SEEING IF IT HAS UP TO DATE TAGS ON IT.

2/1/2019 - no one i	home. lefter door	hanger to call me	concerning camping trailer	in drive way and	house numbers. f/u
2/6/2019					

2/01/2019	X-005497-001	B025	A	P/G	Woodard
				.,-	Jerusalem Rd
EROSION & SE	DIMENT Site visit t	o future site of Woodard Buil	lding to compare site pl	ans to field co	nditions.
2/04/2019	X-005486-001	PM01	٧	PS	POWELL, CYNTHIA 101 HUNTERDALE ROAD
In-Operative \	/ehicle SEVERAL IN	-OPERATIVE VEHICLES ON S	ITE		
2/04/2019	X-005498-001	PM07	٧	LG	Smiles Apartments IIc 809 Spring Street
Trash and Deb	ris PRO-ACTIVE				
OLD PORTABI	LE POOL , OLD FUN	TURE ON PORCH, AND DEBR	IS ON SIDE OF HUOSE		
2/04/2019	X-005499-001	PM07	٧	LG	Mellisa D. Crabtree
					411 Norfleet Street
Trash and Deb	ris PRO-ACTIVE				
OLD LUMBER	PILED UP ,VISABLE	FROM ALLEY			
2/04/2019	X-005502-001	B025	A	P/G	Hancock Peanuts/Severn Meherrin Road
EROSION & SI	EDIMENT Meeting o	n site with RP Watson. Plans	to demolish a few pear	nut storing/pro	ocessing buildings. Contractor
will remove st	eel and wood to an	approved dump/recycling si	te. Will retain same gra	de on site. Nec	eds to provide a site plan and
	onstruction before				(a) (b) (c) (c) (c) (c) (c) (c) (c) (c) (c) (c
2/05/2019	X-005503-001	PM01	V	LG	Cory A. Olds
					652 Hayden Drive

In-Operative Vehicle PRO-ACTIVE
IETTER SENT OWNER AND TENANT

2/05/2019 X-005504-001 PM01 V LG Lavar D. Matthews 1500 West Cir.

In-Operative Vehicle PRO-ACTIVE

SEVERAL CARS BEHIND HOUSE ,LETTER SENT TO OWNER AND TENANT

2/05/2019 X-005505-001 PM11 V DB BAKER'S HOME FOR ADULTS 204 MORTON ST 2385

Other/Misc. COMPLAINT RECEIVED FROM HEALTH DEPARTMENT REGARDING STORAGE.

BOXES, ETC. PILED LESS THAN 12 INCHES FROM CEILING. SPOKE WITH ASSIST. COORDINATOR - EXPAIN TO HER THAT BOXES ETC SHOULD NOT BE LESS THAN 24 INCHES FROM CEILING. WILL FOLLOW UP ON 2/8/2019.

2/05/2019 X-005506-001 PM02 C PS FRANKLIN, CITY OF
100 SOUTH MAIN ST 2385

Main Building Property Maint FRONT DOOR PRESSURE TEST

Tested the two front doors and the two inside vestibule doors. All doors exceeded 5 pounds of pressure to open to a 90 degree. Conditioned upon compliance with the current ADA requirement.

2/06/2019 X-005476-003 PM01 A DB JACQUELINE P & DENNIS TUCKER
112 PAGE ST

Franklin-Southampton

CODE ENFORCEMENT INSPECTIONS COMPLETED FROM: 2/01/2019 to 2/28/2019

Date: 3/18/2019 11:21 am Page 2 of 7

DATE INSP RECORD/INSP INSP TYPE RESULTS INSPECTOR OWNER PROPERTY ADDRESS

Remarks for X-005476-003 continued...

NO RV ON SITE AT ORIGINAL ADDRESS GIVEN OF 100 PAGE STREET.

112 PAGE STREET HAS SMALL PULL BEHIND CAMPER IN DRIVE WAY.

2/1/2019 NO ONE HOME. LEFT DOOR HANGER TO CALL THIS OFFICE CONCERNING CAMPER/TRAILER IN DRIVE WAY. WILL DO UP 2/6/2019.

2/6/2019 SPOKE WITH MS. CANNON AND SHE PRESENTED PERMANENT LICENSE PLATE. TAGS FOR THE

CAMPER/TRAILER.

TIAC	OHIPLI	WIACE:	CLUSE	CH3L.
-				

2/06/2019 X-005507-001 PM03

LG Mummert Henry JR and Sandra 607 Clay Street

Main Building Unsafe Fire damage has made building unsafe for habitation, failing and buner structural members

2/06/2019 X-005508-001 PM03

/ LG Cooper Ricks Sarah 310 Barrett St

Main Building Unsafe failing structural members including roofing material extensive water damage do to neglect, vacant at least four years

2/06/2019

X-005509-001 PM03

LG

LG

DB

Hawks Properties LLC

206 Yeidee Street

Main Building Unsafe Fire has made building unsafe for habitation

2/06/2019 X-005510-001 PM03

10

Turner Betty & Earl A everette

303 Hall Street

Main Building Unsafe Picture shows failing structure

2/08/2019 X-005505-002 PM11

A

BAKER'S HOME FOR ADULTS

204 MORTON ST

Other/Misc. Other/Misc. COMPLAINT RECEIVED FROM HEALTH DEPARTMENT REGARDING STORAGE.

BOXES, ETC. PILED LESS THAN 12 INCHES FROM CEILING. SPOKE WITH ASSIST. COORDINATOR - EXPAIN TO HER THAT BOXES ETC SHOULD NOT BE LESS THAN 24 INCHES FROM CEILING. WILL FOLLOW UP ON 2/8/2019.

-All corrected.

2/11/2019

X-005499-002 PM07

V

LG

Mellisa D. Crabtree

411 Norfleet Street

Trash and Debris Trash and Debris PRO-ACTIVE

OLD LUMBER PILED UP , VISABLE FROM ALLEY

Spoke with Owner And he informed that he was working on it and left his E-mail (thisoldhouse777@frontier.com)

 2/11/2019
 X-005512-001
 B010
 V
 LG
 Dollar Tree Armory Drive

 SIGNS PRO-ACTIVE

 SIGHNS ON RIGHT OF WAY , PICKED AND GIVEN BACK TO OWNER (DOLLAR TREE)

 2/12/2019
 X-005511-001
 PM11
 V
 PS
 POWELL, CYNTHIA

 101 HUNTERDALE ROAD 2385

Other/Misc. REPORT OF CARS BEING WORKED ON IN YARD.

X-005513-001

2/12/2019 X-005511-002 PM11 V LG POWELL, CYNTHIA
101 HUNTERDALE ROAD

Other/Misc. Other/Misc. REPORT OF CARS BEING WORKED ON IN YARD.

Spoke with owner and she informed me she would take care of the problem,

LG PAXTON CONSTRUCTION CORP.
0 SOUTH STREET

Main Building Unsafe DEMO:

2/12/2019

OTHER Complaint - running an automobile shop out of house.

CODE ENFORCEMENT INSPECTIONS COMPLETED FROM: 2/01/2019 to 2/28/2019

Page 3 of 7

Trash and Debris PRO-ACTIVE TRASH AND DEBRIS VISABLE FROM STREET BEHIND HOUSE, LETTER SENT TO OWNER AND TENANT 2/12/2019 X-005516-001 B025 A P/G Twi Main Street EROSION & SEDIMENT Visited property to determine drainage problem and how to remedy. Homeowner was possibly a pond. Previously cleared trees have created a berm like feature on low part of property, needs to remove and open of two parts of property, needs to remove and open of two parts of property, needs to remove and open of two parts of property, needs to remove and open of two parts of property, needs to remove and open of two parts of property, needs to remove and open of two parts of property, needs to remove and open of two parts of property, needs to remove and open of two parts of property, needs to remove and open of two parts of property, needs to remove and open of two parts of property, needs to remove and open of two parts of property, needs to remove and open of two parts of property, needs to remove and open of two parts of property, needs to remove and open of two parts of property, needs to remove and open of two parts of property, needs to remove and open of two parts of property, needs to remove and open of two parts of property, needs to remove and open of two parts of property, needs to remove and open on two parts of property, needs to remove and open of pr	NER Y ADDRESS
(OBVIOUS) 2/12/2019 X-005514-001 PM04 V LG LAWRENCE AND I SO1 WALNUT CORRESSORY Building Prop. Maint DEMO: OBVIOUS, SEE PICTURE 2/12/2019 X-005515-001 PM07 V LG Walters, I 510 Pretters and Debris PRO-ACTIVE TRASH AND DEBRIS VISABLE FROM STREET BEHIND HOUSE, LETTER SENT TO OWNER AND TENANT 2/12/2019 X-005516-001 B025 A P/G Twing Main Street ROSION & SEDIMENT Visited property to determine drainage problem and how to remedy. Homeowner was possibly a pond. Previously cleared trees have created a berm like feature on low part of property, needs to remove and open water to pass through to see if issues are solved. 2/13/2019 X-005517-001 PM07 V LG Eric 211 hogs frash and Debris Pro-Active construction debris left from abandoned Project 2/14/2019 X-005518-001 PM01 V LG Bowers, Ja 1313 Vigin in-Operative Vehicle PRO-ACTIVE PLUS 2/14/2019 X-005519-001 PM03 V LG United Pri 202 Cobi Main Building Unsafe FAILING STRUCTURAL MEMBERS , ROOF CAVED IN , 2/14/2019 X-005500-001 B023 A BG Pa Wakefie P-1-1 (IDENTIFICATION) Address for new home on Wakefield Road 2/15/2019 X-005452-002 PM02 A B FARAKLIN TOWN 610 NORTH H Main Building Property Maint REPORT OF HAND RAILS AND GUARD RAILS MISSING ON PORCH. ORIGINALLY REPORTED 12/11/2018. LETTER SENT 1/15/2019. WILL FOLLOW UP IN 30 DAYS. 2/15/2019 - In compliance. close. 2/15/2019 - Vehicle has ben removed. Close case.	
Coessory Building Prop. Maint DEMO: OBVIOUS , SEE PICTURE 2/12/2019 X-005515-001 PM07 V LG Walters , I 510 Pretter Frash and Debris PRO-ACTIVE FRASH AND DEBRIS VISABLE FROM STREET BEHIND HOUSE , LETTER SENT TO OWNER AND TENANT 2/12/2019 X-005516-001 B025 A P/G Twi Main Street FROSION & SEDIMENT Visited property to determine drainage problem and how to remedy. Homeowner was possibly a pond. Previously cleared trees have created a berm like feature on low part of property, needs to remove and open I water to pass through to see if issues are solved. 2/13/2019 X-005517-001 PM07 V LG Eric 211 hoga rash and Debris Pro-Active construction debris left from abandoned Project 2/14/2019 X-005518-001 PM01 V LG Bowers, Ja 1313 Vigin re-Operative Vehicle PRO-ACTIVE PLUS 2/14/2019 X-005518-001 PM03 V LG United Pri 202 Cobi Main Building Unsafe FAILING STRUCTURAL MEMBERS , ROOF CAVED IN , 2/14/2019 X-005520-001 B023 A BG Pa Wakefiel 2/15/2019 X-005545-002 PM02 A DB FRANKLIN TOWN 610 NORTH in Main Building Property Maint REPORT OF HAND RAILS AND GUARD RAILS MISSING ON PORCH. ORIGINALLY REPORTED 12/11/2018. LETTER SENT 1/15/2019. WILL FOLLOW UP IN 30 DAYS. 2/15/2019 - In compliance. close. 2/15/2019 - Vehicle has ben removed. Close case.	
OBVIOUS , SEE PICTURE 2/12/2019 X-005515-001 PM07 V LG Walters , 1510 Pretic Frash and Debris PRO-ACTIVE TRASH AND DEBRIS VISABLE FROM STREET BEHIND HOUSE , LETTER SENT TO OWNER AND TENANT 2/12/2019 X-005516-001 B025 A P/G Twi Main Street EROSION & SEDIMENT Visited property to determine drainage problem and how to remedy. Homeowner was possibly a pond. Previously cleared trees have created a berm like feature on low part of property, needs to remove and open a water to pass through to see if issues are solved. 2/13/2019 X-005517-001 PM07 V LG Eric 2/11/2019 X-005518-001 PM07 V LG Bowers, Ja 1313 Vigin Frash and Debris Pro-Active construction debris left from abandoned Project 2/14/2019 X-005518-001 PM01 V LG Bowers, Ja 1313 Vigin (n-Operative Vehicle PRO-ACTIVE PLUS 2/14/2019 X-005519-001 PM03 V LG United Pri 202 Cobi Main Building Unsafe FAILING STRUCTURAL MEMBERS , ROOF CAVED IN , 2/14/2019 X-005520-001 B023 A BG Pa Wakefiel 9-1-1 (IDENTIFICATION) Address for new home on Wakefield Road 2/15/2019 X-005452-002 PM02 A DB FRANKLIN TOWN 610 NORTH F Main Building Property Maint Main Building Property Maint REPORT OF HAND RAILS AND GUARD RAILS MISSING ON PORCCH. ORIGINALLY REPORTED 12/11/2018. LETTER SENT 1/15/2019. WILL FOLLOW UP IN 30 DAYS. 2/15/2019 X-005500-002 PM01 A DB JAMES C. & LOT 117 PAGE 117	
2/12/2019 X-005515-001 PM07 V LG Walters, I 510 Pretic Frash and Debris PRO-ACTIVE TRASH AND DEBRIS VISABLE FROM STREET BEHIND HOUSE, LETTER SENT TO OWNER AND TENANT 2/12/2019 X-005516-001 B025 A P/G Twi Main Street BENOSION & SEDIMENT Visited property to determine drainage problem and how to remedy. Homeowner was possibly a pond. Previously cleared trees have created a berm like feature on low part of property, needs to remove and open a water to pass through to see if issues are solved. 2/13/2019 X-005517-001 PM07 V LG Eric 211 hoga Frash and Debris Pro-Active construction debris left from abandoned Project 2/14/2019 X-005518-001 PM01 V LG Bowers, Ja 1313 Vigin (In-Operative Vehicle PRO-ACTIVE PLUS 2/14/2019 X-005519-001 PM03 V LG United Pri 202 Cobi Main Building Unsafe FAILING STRUCTURAL MEMBERS , ROOF CAVED IN , 2/14/2019 X-005520-001 B023 A BG PA	
Trash and Debris PRO-ACTIVE TRASH AND DEBRIS VISABLE FROM STREET BEHIND HOUSE , LETTER SENT TO OWNER AND TENANT 2/12/2019 X-005516-001 8025 A P/G Twi Main Street ROSION & SEDIMENT Visited property to determine drainage problem and how to remedy. Homeowner was possibly a pond. Previously cleared trees have created a berm like feature on low part of property, needs to remove and open in water to pass through to see if issues are solved. 2/13/2019 X-005517-001 PM07 V LG Eric 2/11/2019 X-005517-001 PM07 V LG Bowers, Ja 1313 Vigin Trash and Debris Pro-Active construction debris left from abandoned Project 2/14/2019 X-005518-001 PM01 V LG Bowers, Ja 1313 Vigin In-Operative Vehicle PRO-ACTIVE PLUS 2/14/2019 X-005519-001 PM03 V LG United Pri 2/02 Cobi Main Building Unsafe FAILING STRUCTURAL MEMBERS , ROOF CAVED IN , 2/14/2019 X-005520-001 B023 A BG Pa Wakefie 3-1-1 (IDENTIFICATION) Address for new home on Wakefield Road 2/15/2019 X-005452-002 PM02 A DB FRANKLIN TOWN 610 NORTH H Main Building Property Maint Main Building Property Maint REPORT OF HAND RAILS AND GUARD RAILS MISSING ON PORCH. ORIGINALLY REPORTED 12/11/2018. LETTER SENT 1/15/2019. WILL FOLLOW UP IN 30 DAYS. 2/15/2019 - In compliance. close. 2/15/2019 - vehicle has ben removed. Close case.	
TRASH AND DEBRIS VISABLE FROM STREET BEHIND HOUSE , LETTER SENT TO OWNER AND TENANT 2/12/2019 X-005516-001 B025 A P/G Twi Main Street ROSION & SEDIMENT Visited property to determine drainage problem and how to remedy. Homeowner was possibly in pond. Previously cleared trees have created a berm like feature on low part of property, needs to remove and open in water to pass through to see if issues are solved. 2/13/2019 X-005517-001 PM07 V LG Eric 2/11/2019 X-005517-001 PM07 V LG Bowers, Ja 1313 Vigin Trash and Debris Pro-Active construction debris left from abandoned Project 2/14/2019 X-005518-001 PM01 V LG Bowers, Ja 1313 Vigin in-Operative Vehicle PRO-ACTIVE PLUS 2/14/2019 X-005519-001 PM03 V LG United Pri 2/02 Cobi Main Building Unsafe FAILING STRUCTURAL MEMBERS , ROOF CAVED IN , 2/14/2019 X-005520-001 B023 A BG Pa Wakefiel 3-1-1 (IDENTIFICATION) Address for new home on Wakefield Road 2/15/2019 X-005452-002 PM02 A DB FRANKLIN TOWN 610 NORTH H Main Building Property Maint Main Building Property Maint REPORT OF HAND RAILS AND GUARD RAILS MISSING ON PORCH. ORIGINALLY REPORTED 12/11/2018. LETTER SENT 1/15/2019. WILL FOLLOW UP IN 30 DAYS. 2/15/2019 - in compliance. close. 2/15/2019 X-005500-002 PM01 A DB JAMES C. & LOT 117 PAGI In-Operative Vehicle In-Operative Vehicle SEND CITATION. f/u on IOV	toy & Mary w Street
A P/G Twi Main Street ROSION & SEDIMENT Visited property to determine drainage problem and how to remedy. Homeowner was possibly a pond. Previously cleared trees have created a berm like feature on low part of property, needs to remove and open of water to pass through to see if issues are solved. 2/13/2019 X-005517-001 PM07 V LG Eric 211 hoga Trash and Debris Pro-Active construction debris left from abandoned Project 2/14/2019 X-005518-001 PM01 V LG Bowers, Ja 1313 Vigin in-Operative Vehicle PRO-ACTIVE PLUS 2/14/2019 X-005519-001 PM03 V LG United Pri 202 Cobl Main Building Unsafe FAILING STRUCTURAL MEMBERS , ROOF CAVED IN , 2/14/2019 X-005520-001 B023 A BG Pa Wakefie 3-1-1 (IDENTIFICATION) Address for new home on Wakefield Road 2/15/2019 X-005452-002 PM02 A DB FRANKLIN TOWN 610 NORTH H Main Building Property Maint Main Building Property Maint REPORT OF HAND RAILS AND GUARD RAILS MISSING ON PORCH. ORIGINALLY REPORTED 12/11/2018. LETTER SENT 1/15/2019. WILL FOLLOW UP IN 30 DAYS. 2/15/2019 X-005500-002 PM01 A DB JAMES C. & LOF 117 PAGI In-Operative Vehicle In-Operative Vehicle SEND CITATION. f/u on IOV 2/15/2019 - vehicle has ben removed. Close case.	
Main Street EROSION & SEDIMENT Visited property to determine drainage problem and how to remedy. Homeowner was possibly a pond. Previously cleared trees have created a berm like feature on low part of property, needs to remove and open in water to pass through to see if issues are solved. 2/13/2019 X-005517-001 PM07 V LG Eric 211 hoga Trash and Debris Pro-Active construction debris left from abandoned Project 2/14/2019 X-005518-001 PM01 V LG Bowers, Ja 1313 Vigin (In-Operative Vehicle PRO-ACTIVE PLUS 2/14/2019 X-005519-001 PM03 V LG United Pri 202 Cobi Main Building Unsafe FAILING STRUCTURAL MEMBERS , ROOF CAVED IN , 2/14/2019 X-005520-001 B023 A BG Pa Wakefie 9-1-1 (IDENTIFICATION) Address for new home on Wakefield Road 2/15/2019 X-005452-002 PM02 A DB FRANKLIN TOWN 610 NORTH is Main Building Property Maint Main Building Property Maint REPORT OF HAND RAILS AND GUARD RAILS MISSING ON PORCH. ORIGINALLY REPORTED 12/11/2018. LETTER SENT 1/15/2019. WILL FOLLOW UP IN 30 DAYS. 2/15/2019 - in compliance. close. 2/15/2019 X-005500-002 PM01 A DB JAMES C. & LOI 117 PAGE In-Operative Vehicle In-Operative Vehicle SEND CITATION. 1/u on IOV	
a pond. Previously cleared trees have created a berm like feature on low part of property, needs to remove and open inwater to pass through to see if issues are solved. 2/13/2019 X-005517-001 PM07 V LG Eric 211 hoga Frash and Debris Pro-Active construction debris left from abandoned Project 2/14/2019 X-005518-001 PM01 V LG Bowers, Ja 1313 Vigin In-Operative Vehicle PRO-ACTIVE PLUS 2/14/2019 X-005519-001 PM03 V LG United Pri 202 Cobl Main Building Unsafe FAILING STRUCTURAL MEMBERS , ROOF CAVED IN , 2/14/2019 X-005520-001 B023 A BG Pa Wakefiel 3-1-1 (IDENTIFICATION) Address for new home on Wakefield Road 2/15/2019 X-005452-002 PM02 A DB FRANKLIN TOWN 610 NORTH H Main Building Property Maint Main Building Property Maint REPORT OF HAND RAILS AND GUARD RAILS MISSING ON PORCH. ORIGINALLY REPORTED 12/11/2018. LETTER SENT 1/15/2019. WILL FOLLOW UP IN 30 DAYS. 2/15/2019 - in compliance. close. 2/15/2019 X-005500-002 PM01 A DB JAMES C. & LOT 117 PAGE In-Operative Vehicle In-Operative Vehicle SEND CITATION. f/u on IOV 2/15/2019 - vehicle has ben removed. Close case.	sdale Newsoms
water to pass through to see if issues are solved. 2/13/2019 X-005517-001 PM07 V LG Eric 211 hoga Frash and Debris Pro-Active construction debris left from abandoned Project 2/14/2019 X-005518-001 PM01 V LG Bowers, Ja 1313 Vigin (In-Operative Vehicle PRO-ACTIVE PLUS 2/14/2019 X-005519-001 PM03 V LG United Pri 202 Cobl Main Building Unsafe FAILING STRUCTURAL MEMBERS , ROOF CAVED IN , 2/14/2019 X-005520-001 B023 A BG Pa Wakefiel Po-1-1 (IDENTIFICATION) Address for new home on Wakefield Road 2/15/2019 X-005452-002 PM02 A DB FRANKLIN TOWN 610 NORTH H Main Building Property Maint Main Building Property Maint REPORT OF HAND RAILS AND GUARD RAILS MISSING ON PORCH. ORIGINALLY REPORTED 12/11/2018. LETTER SENT 1/15/2019. WILL FOLLOW UP IN 30 DAYS. 2/15/2019 - in compliance. close. 2/15/2019 - vehicle has ben removed. Close case.	considering
2/13/2019 X-005517-001 PM07 V LG Eric 211 hoga Frash and Debris Pro-Active construction debris left from abandoned Project 2/14/2019 X-005518-001 PM01 V LG Bowers, Ja 1313 Vigin (n-Operative Vehicle PRO-ACTIVE PLUS 2/14/2019 X-005519-001 PM03 V LG United Pric 202 Cobi Main Building Unsafe FAILING STRUCTURAL MEMBERS , ROOF CAVED IN , 2/14/2019 X-005520-001 B023 A BG Pa Wakefie 3-1-1 (IDENTIFICATION) Address for new home on Wakefield Road 2/15/2019 X-005452-002 PM02 A DB FRANKLIN TOWN 610 NORTH F Main Building Property Maint REPORT OF HAND RAILS AND GUARD RAILS MISSING ON PORCH. ORIGINALLY REPORTED 12/11/2018. LETTER SENT 1/15/2019. WILL FOLLOW UP IN 30 DAYS. 2/15/2019 - in compliance. close. 2/15/2019 X-005500-002 PM01 A DB JAMES C. & LOF 117 PAGE (In-Operative Vehicle In-Operative Vehicle SEND CITATION. f/u on IOV 2/15/2019 - vehicle has ben removed. Close case.	ıp area for
Trash and Debris Pro-Active construction debris left from abandoned Project 2/14/2019 X-005518-001 PM01 V LG Bowers, Ja 1313 Vigin In-Operative Vehicle PRO-ACTIVE PLUS 2/14/2019 X-005519-001 PM03 V LG United Pri 202 Cobl Main Building Unsafe FAILING STRUCTURAL MEMBERS , ROOF CAVED IN , 2/14/2019 X-005520-001 B023 A BG Pa Wakefie 9-1-1 (IDENTIFICATION) Address for new home on Wakefield Road 2/15/2019 X-005452-002 PM02 A DB FRANKLIN TOWN 610 NORTH F Main Building Property Maint Main Building Property Maint REPORT OF HAND RAILS AND GUARD RAILS MISSING ON PORCH. ORIGINALLY REPORTED 12/11/2018. LETTER SENT 1/15/2019. WILL FOLLOW UP IN 30 DAYS. 2/15/2019 - in compliance. close. 2/15/2019 X-005500-002 PM01 A DB JAMES C. & LOT 117 PAGE In-Operative Vehicle In-Operative Vehicle SEND CITATION. f/u on IOV	
construction debris left from abandoned Project 2/14/2019 X-005518-001 PM01 V LG Bowers, Ja 1313 Vigin In-Operative Vehicle PRO-ACTIVE PLUS 2/14/2019 X-005519-001 PM03 V LG United Pri 202 Cobi Main Building Unsafe FAILING STRUCTURAL MEMBERS , ROOF CAVED IN , 2/14/2019 X-005520-001 B023 A BG Pa Wakefie 9-1-1 (IDENTIFICATION) Address for new home on Wakefield Road 2/15/2019 X-005452-002 PM02 A DB FRANKLIN TOWN 610 NORTH H Main Building Property Maint Main Building Property Maint REPORT OF HAND RAILS AND GUARD RAILS MISSING ON PORCH. ORIGINALLY REPORTED 12/11/2018. LETTER SENT 1/15/2019. WILL FOLLOW UP IN 30 DAYS. 2/15/2019 X-005500-002 PM01 A DB JAMES C. & LOG 117 PAGE IN-Operative Vehicle In-Operative Vehicle SEND CITATION. f/u on IOV 2/15/2019 - vehicle has ben removed. Close case.	Cross rt street
2/14/2019 X-005518-001 PM01 V LG Bowers, Ja 1313 Vigin In-Operative Vehicle PRO-ACTIVE PLUS 2/14/2019 X-005519-001 PM03 V LG United Pri 202 Cobi Main Building Unsafe FAILING STRUCTURAL MEMBERS , ROOF CAVED IN , 2/14/2019 X-005520-001 B023 A BG Pa Wakefie 9-1-1 (IDENTIFICATION) Address for new home on Wakefield Road 2/15/2019 X-005452-002 PM02 A DB FRANKLIN TOWN 610 NORTH H Main Building Property Maint Main Building Property Maint REPORT OF HAND RAILS AND GUARD RAILS MISSING ON PORCH. ORIGINALLY REPORTED 12/11/2018. LETTER SENT 1/15/2019. WILL FOLLOW UP IN 30 DAYS. 2/15/2019 - in compliance. close. 2/15/2019 X-005500-002 PM01 A DB JAMES C. & LOG 117 PAGE In-Operative Vehicle In-Operative Vehicle SEND CITATION. f/u on IOV	
In-Operative Vehicle PRO-ACTIVE PLUS 2/14/2019 X-005519-001 PM03 V LG United Pri 202 Cobi Main Building Unsafe FAILING STRUCTURAL MEMBERS , ROOF CAVED IN , 2/14/2019 X-005520-001 B023 A BG Pa Wakefiel P-1-1 (IDENTIFICATION) Address for new home on Wakefield Road 2/15/2019 X-005452-002 PM02 A DB FRANKLIN TOWN 610 NORTH H Main Building Property Maint REPORT OF HAND RAILS AND GUARD RAILS MISSING ON PORCH. ORIGINALLY REPORTED 12/11/2018. LETTER SENT 1/15/2019. WILL FOLLOW UP IN 30 DAYS. 2/15/2019 - in compliance. close. 2/15/2019 X-005500-002 PM01 A DB JAMES C. & LOT 117 PAGE (In-Operative Vehicle In-Operative Vehicle SEND CITATION. f/u on IOV 2/15/2019 - vehicle has ben removed. Close case.	
PRO-ACTIVE PLUS 2/14/2019 X-005519-001 PM03 V LG United Pri 202 Cobin Building Unsafe FAILING STRUCTURAL MEMBERS , ROOF CAVED IN , 2/14/2019 X-005520-001 B023 A BG Pa Wakefield Policy (IDENTIFICATION) Address for new home on Wakefield Road 2/15/2019 X-005452-002 PM02 A DB FRANKLIN TOWN 610 NORTH Health Building Property Maint REPORT OF HAND RAILS AND GUARD RAILS MISSING ON PORCH. ORIGINALLY REPORTED 12/11/2018. LETTER SENT 1/15/2019. WILL FOLLOW UP IN 30 DAYS. 2/15/2019 - In compliance. close. 2/15/2019 X-005500-002 PM01 A DB JAMES C. & LOTE 117 PAGE In-Operative Vehicle In-Operative Vehicle SEND CITATION. f/u on IOV	mes & Velma ia Street
2/14/2019 X-005519-001 PM03 V LG United Pri 202 Cobi Main Building Unsafe FAILING STRUCTURAL MEMBERS , ROOF CAVED IN , 2/14/2019 X-005520-001 B023 A BG Pa Wakefiel P-1-1 (IDENTIFICATION) Address for new home on Wakefield Road 2/15/2019 X-005452-002 PM02 A DB FRANKLIN TOWN 610 NORTH H Main Building Property Maint Main Building Property Maint REPORT OF HAND RAILS AND GUARD RAILS MISSING ON PORCH. ORIGINALLY REPORTED 12/11/2018. LETTER SENT 1/15/2019. WILL FOLLOW UP IN 30 DAYS. 2/15/2019 - in compliance. close. 2/15/2019 X-005500-002 PM01 A DB JAMES C. & LOF 117 PAGE In-Operative Vehicle In-Operative Vehicle SEND CITATION. f/u on IOV	
Main Building Unsafe FAILING STRUCTURAL MEMBERS , ROOF CAVED IN , 2/14/2019 X-005520-001 B023 A BG Pa Wakefie 9-1-1 (IDENTIFICATION) Address for new home on Wakefield Road 2/15/2019 X-005452-002 PM02 A DB FRANKLIN TOWN 610 NORTH H Main Building Property Maint Main Building Property Maint REPORT OF HAND RAILS AND GUARD RAILS MISSING ON PORCH. ORIGINALLY REPORTED 12/11/2018. LETTER SENT 1/15/2019. WILL FOLLOW UP IN 30 DAYS. 2/15/2019 - in compliance. close. 2/15/2019 X-005500-002 PM01 A DB JAMES C. & LOF 117 PAGE In-Operative Vehicle In-Operative Vehicle SEND CITATION. f/u on IOV	
2/14/2019 X-005520-001 B023 A BG Pa Wakefie 9-1-1 (IDENTIFICATION) Address for new home on Wakefield Road 2/15/2019 X-005452-002 PM02 A DB FRANKLIN TOWN 610 NORTH H Main Building Property Maint Main Building Property Maint REPORT OF HAND RAILS AND GUARD RAILS MISSING ON PORCH. ORIGINALLY REPORTED 12/11/2018. LETTER SENT 1/15/2019. WILL FOLLOW UP IN 30 DAYS. 2/15/2019 - in compliance. close. 2/15/2019 X-005500-002 PM01 A DB JAMES C. & LOF 117 PAGE In-Operative Vehicle In-Operative Vehicle SEND CITATION. f/u on IOV 2/15/2019 - vehicle has ben removed. Close case.	ce of Peace Street
Wakefie 9-1-1 (IDENTIFICATION) Address for new home on Wakefield Road 2/15/2019 X-005452-002 PM02 A DB FRANKLIN TOWN 610 NORTH H Main Building Property Maint Main Building Property Maint REPORT OF HAND RAILS AND GUARD RAILS MISSING ON PORCH. ORIGINALLY REPORTED 12/11/2018. LETTER SENT 1/15/2019. WILL FOLLOW UP IN 30 DAYS. 2/15/2019 - in compliance. close. 2/15/2019 X-005500-002 PM01 A DB JAMES C. & LOF 117 PAGE In-Operative Vehicle In-Operative Vehicle SEND CITATION. f/u on IOV 2/15/2019 - vehicle has ben removed. Close case.	
2/15/2019 X-005452-002 PM02 A DB FRANKLIN TOWN 610 NORTH H Main Building Property Maint Main Building Property Maint REPORT OF HAND RAILS AND GUARD RAILS MISSING ON PORCH. ORIGINALLY REPORTED 12/11/2018. LETTER SENT 1/15/2019. WILL FOLLOW UP IN 30 DAYS. 2/15/2019 - in compliance. close. 2/15/2019 X-005500-002 PM01 A DB JAMES C. & LOF 117 PAGE In-Operative Vehicle In-Operative Vehicle SEND CITATION. f/u on IOV 2/15/2019 - vehicle has ben removed. Close case.	rrish d Road
610 NORTH H Main Building Property Maint Main Building Property Maint REPORT OF HAND RAILS AND GUARD RAILS MISSING ON PORCH. ORIGINALLY REPORTED 12/11/2018. LETTER SENT 1/15/2019. WILL FOLLOW UP IN 30 DAYS. 2/15/2019 - in compliance. close. 2/15/2019 X-005500-002 PM01 A DB JAMES C. & LOR 117 PAGE In-Operative Vehicle In-Operative Vehicle SEND CITATION. f/u on IOV 2/15/2019 - vehicle has ben removed. Close case.	
PORCH. ORIGINALLY REPORTED 12/11/2018. LETTER SENT 1/15/2019. WILL FOLLOW UP IN 30 DAYS. 2/15/2019 - in compliance. close. 2/15/2019 X-005500-002 PM01 A DB JAMES C. & LOF 117 PAGE In-Operative Vehicle In-Operative Vehicle SEND CITATION. f/u on IOV 2/15/2019 - vehicle has ben removed. Close case.	IGH STREET
2/15/2019 X-005500-002 PM01 A DB JAMES C. & LOF 117 PAGE In-Operative Vehicle In-Operative Vehicle SEND CITATION. f/u on IOV 2/15/2019 - vehicle has ben removed. Close case.	SECOND FLOOR
117 PAGE In-Operative Vehicle In-Operative Vehicle SEND CITATION. f/u on IOV 2/15/2019 - vehicle has ben removed. Close case.	<u> </u>
2/15/2019 - vehicle has ben removed. Close case.	ALEE W WRIGHT
2/15/2019 X-005501-002 PM01 V DB TENECIA	
101 PAGI	WALTON
In-Operative Vehicle In-Operative Vehicle SEND CITATION/notice. f/u 2/28/2019.	
2/12/2019 - received phone call from Terry Wiggins 757 805-6201. will have red mustang removed by 2/28/2019. w	/f/u
3/1/2019	1567 BT
2/15/2019 X-005522-001 Z009 V DB Cynthia 101 Hunter	B Powell

CODE ENFORCEMENT INSPECTIONS COMPLETED FROM: 2/01/2019 to 2/28/2019

Page 4 of 7

DATE INSP	RECORD/INSP	INSP TYPE	RESULTS	INSPECTOR	OWNER PROPERTY ADDRESS
temarks for X	-005522-001 conti	nued	•		
sent request t	to submit Zoning C	learance.			
2/15/2019	X-005524-001	PM01	V	LG	
n Onorativo V	/ehicle PRO-ACTIV	=			312 Harrison Street
			EN SITTING OVER 60 DAYS		
2/15/2019	X-005525-001	PM01	٧	LG	
5 5					300 Harrison Street
and a second second second in the second second	ehicle PRO-ACTIV				
TARAM .		109-20-000	II car visable from side stree		
2/15/2019	X-005528-001	PM01	V	re	Calvin Sing
in-Onerative V	/ehicle Complaint o	f abandon car on apart	ment property		Pace Street Apartments
2/19/2019	X-005523-001		A	PS	RAINEY, JOHN T. & NAOMI O.
_,,,			n		805 WALNUT STREET
OTHER/BUILD	ING POSSIBLE GA	RAGE APARTMENT ON F	PREMISES.		
		1			
THERE IS AN E	XISTING APT. OVE	R GARAGE. NO ONE LIV	/ING IN IT, CLOSE,		
2/19/2019	X-005525-002	PM01	A	LG	300 Harrison Street
n-Operative V	/ehicle Tags have h	een renewd on bot cars	•		300 narrison street
2/19/2019	X-005526-001	PM01	C	LG	
_,,		9		.=3	
(n-Operative \	/ehicle				
2/19/2019	X-005527-001	Z006	V	LG	Aromry drive , city of franklin
				_	
			COUNCIL AND AMORY DRIV		
2/20/2019	X-005511-003	PM11	V	B/G	POWELL, CYNTHIA 101 HUNTERDALE ROAD
Other/Misc. O	ther/Misc. REPORT	OF CARS BEING WORK	(ED ON IN YARD.		101 HOWERDALE ROAD
2/20/2019	X-005528-002		A	LG	Calvin Sing
		1			Pace Street Apartments
In-Operative \	/ehicle In-Operativ	e Vehicle Complaint of	abandon car on apartment p	roperty :	
		car has been removed f	rom property		
		1			
2/20/2019	X-005530-001	PM01	v	LG	
~/ ZU/ ZU13	V-003330-00T	FUUL	v	LG	820 COOLSPRING STREET
In-Operative \	Vehicle RED VAN V	ISABLE FROM STREET,	SITTING OVER 60 DAYS		e de la composició de la c
2/20/2019	X-005531-001	PM07	V	LG	
					1225 SOUTH STREET
			ER WITH COD INFORMATIO	-	
2/20/2019	X-005532-001	PM07	V	LG	207 UALL STREET
Track and Dat	orie I FET DOOD HA	NGER WITH CODE INFO	DMATTON		307 HALL STREET
2/20/2019	X-005511-004	-	C	LG	POWELL, CYNTHIA
Z	V-0033TT-004	PRIA	· ·	LG	101 HUNTERDALE ROAD

Other/Misc. Other/Misc. REPORT OF CARS BEING WORKED ON IN YARD.

SPOKE WITH RESIDENT AND THEY SAID THEY NEEDED A LITTLE MORE TIME DO TO RAIN AND THE CARS WERE BEING

Franklin-Southampton

CODE ENFORCEMENT INSPECTIONS COMPLETED FROM: 2/01/2019 to 2/28/2019

Page 5 of 7

Date: 3/18/2019 11:21 am

211 Hogart

DATE INSP RECORD/INSP INSP TYPE RESULTS INSPECTOR **OWNER PROPERTY ADDRESS** Remarks for X-005511-004 continued... **REMOVED** 2/20/2019 X-005534-001 P011 P/G **Belmont Peanuts RT 58** STORMWATER Site Plan/BMP/Stormwater Calculation review with Kimley Horn and Belmont Peanuts representatives. 2/21/2019 X-005533-001 PM01 LG **Barbara Reid 0 Bracy Street** In-Operative Vehicle PRO-ACTIVE, blue car under car port sent letter to owner that was listed on GIS 2/21/2019 X-005524-003 PM01 C LG 312 Harrison Street In-Operative Vehicle spoke wit tenant and he told me he would begin working on removing the cars, 2/21/2019 X-005537-001 DB T K S PROPERTIES LLC **516 NORTH MAIN STREET**

Other/Misc. REPORTED OF WORK BEING DONE WITHOUT PERMIT(S).

ISSUE A "stop work order" until appropriate permits have been purchased.

Zoning CLEARANCE HAS BEEN APPROVED CONTINGENT UPON THE FOLLOWING:

- -PERMITS TO BE PURCHASED.
- acquired all necessary permits for alterations, installations.
- -INSPECTION TO BE PERFORMED BEFORE OPENING.

2/22/2019	X-005554-001	E013	A	DB	HILL, GEORGE 23024 MEHERRIN ROAD
METER RELEAS	SE				
-PLEASE RELE	ASE THE 200 METE	R FOR 23024 MEHERRIN	ROAD		
2/22/2019	X-005538-001	Z010	A	LG	Kirwan 300 Lee STreet
CONSULTS Co	ntact owner to give	listing agent numbers th	at he asked for		
2/25/2019	X-005552-001	PM11	v	DB	CHARLOTTE G. KROUSE 601 CLAY STREET
		6 OPEN - PEOPLE/KIDS M : BOARDED UP AND ALSO	AYBE TRESPASSING. WINDOWS. CONTACTED N	AS. TOYBEARA	AT (301)807-0749. SHE WILL GET
			W/F/U IN 30 DAYS ON 3/		(
2/25/2019	X-005582-001	PM02	v	S&B	MCGUIRE, PATRICK 18195 RAILROAD AVE
Main Building	Property Maint A P	ublic Nuisance letter will	be sent detailed violations.	See file.	
2/25/2019	X-005539-001	PM07	V	LG	P. Daniel Crumpler 3rd 1225 South Street
Trash and Deb	ris PRO-ACTIVE				
LETTER SEN	IT TO OWNER				
2/25/2019	X-005540-001	PM07	Α	LG	

208 Stone Wall Street

CODE ENFORCEMENT INSPECTIONS COMPLETED FROM: 2/01/2019 to 2/28/2019

Page 6 of 7

DATE INSP	RECORD/INSP	INSP TYPE	RESULTS	INSPECTOR	OWNER PROPERTY ADDRESS
Remarks for X	-005540-001 conti	nued		S	
2/25/2019	X-005541-001	PM01	V	LG	
					308 Hogart st
In-Operative \	/ehicle two IOV,s le	eft door notice			
2/25/2019	X-005542-001	PM01	٧	re	219 Cobb Street
In-Operative \	/ehicle Several IOV	, left door notice			
2/26/2019	X-005543-001	PM07	٧	LG	Melissa B. hill
					809 Coolspring Street
Trash and Deb	ris Trash and debri	s including old obove groun	d pool , furniture, other	debris,	
notice sent to	owner				
2/26/2019	X-005544-001	PM07	v	LG	
					601 South High Street
Trash and Deb	oris Lots of appliant	es in yard (10 Days)			
2/26/2019	X-005546-001	B022	V	PS	FRHA

INVESTIGATION INVESTIGATION OF FIRE ALARM, ELEVATOR AND SPRINKLER SYSTEM.

Concerns of power being disconnected and fire alarm, sprinkler system and elevator being inoperational.

Made site visit and met with Mr. Barrett, maintenance from FRHA.

The following was noted at the time of inspection.

- 1) Sprinkler system has current third party inspection and test tag.
- 2) Elevator is out of compliance per inspection record in elevator car.
- 3) Fire alarm per Mr. Barrett is not funtioning properly.
- 4)Advised Mr. Barrett to forward a copy of the current inspection record for the FA.

Noted the fire alarm system, common lighting, common

2/26/2019	X-005547-001	Z006	V	LG	City of Franklin Armory Drive
SIGNS Sign pi	cked up on the corr	er of Armory Drive and C	commerce Park rd ,, will cal	l owner for pic	ck up
2/26/2019	X-005536-001	B022	٧	DB	COGGSDALE, JAMES 500 NORTH HIGH ST 2385

INVESTIGATION - Exterior needs repairs.

- Structural Members need replace.
- Rotten exterior walls.
- Broken glass.
- Rodents infested.

Send citation to submit a plan of action including a time table to complete the repairs. Cert.#7016 0910 001 5960 3433. w/f up

3/27/2019					
2/27/2019	X-005548-001	PM03	V	LG	Paxton Constuction Corp 0 South Street
Main Building	Unsafe 0 South Str	eet ,old service Station bui	lding Roof cave in and ma	or stuctural D	amage
2/27/2019	X-005473-002	PM07	V	LG	Winslow Alan J. 307 Bogart St
Trash and Deb contruction d	ris Trash and Debri ebris	s Pro-active			
letter sent to	wner and tenant				
2/28/2019	X-005550-001	PM01	v	IG	Mahle A. Rutler

Franklin-Southampton

CODE ENFORCEMENT INSPECTIONS COMPLETED FROM: 2/01/2019 to 2/28/2019

Date: 3/18/2019 11:21 am
Page 7 of 7

DATE INSP	RECORD/INSP	INSP TYPE	RESULTS	INSPECTOR	OWNER PROPERTY ADDRESS
Remarks for X	-005550-001 conti	nued			
2/28/2019	X-005551-001	PM01	V	LG	WAVERLY AND MARTHA COUNCIL 212 STONE WALL
In-Operative V	ehicle PRO-ACTIVE	, IOV LEFT NOTICE AND	CODE INFO ON FEB.28		
2/28/2019	X-005553-001	Z010	V	LG	Lillie Hunt And Alponse Boone 715 Orchard Street

TOTAL # of INSPECTIONS: 67

Project Status Report





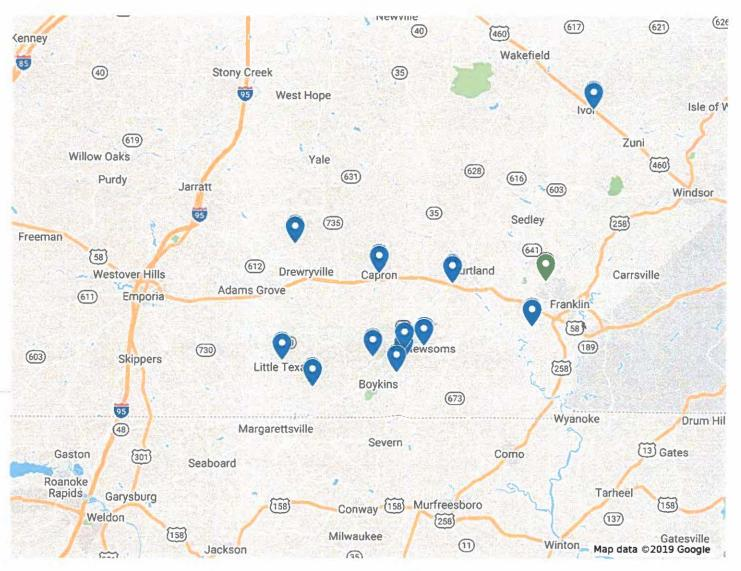
Environmental Services Division February 2019

: City of Franklin

: Southampton County

Active Construction Projects

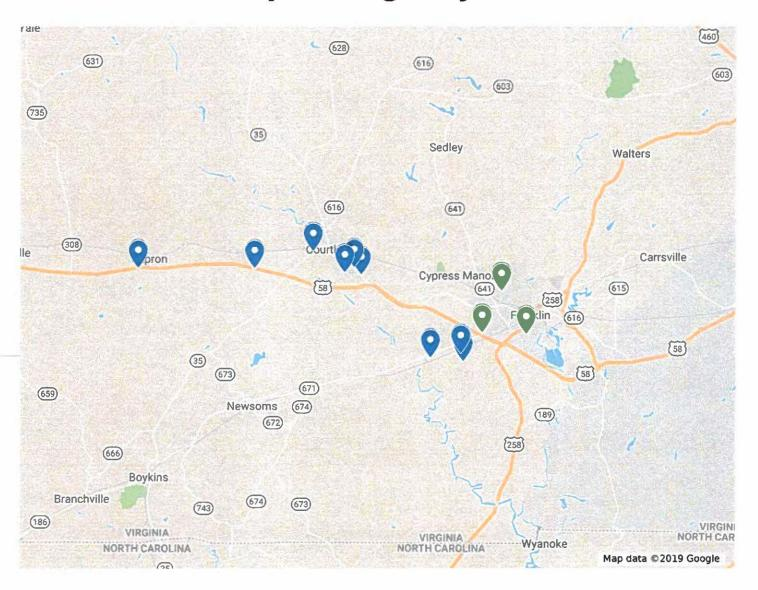
March 2019 Rock Church of Franklin Solar Farm-Pod A Solar Farm-Pod B Solar Farm-Pod C Solar Farm-Pod E Newsoms Fire Station Capron Fire Station Titan Sand Pit Rising Star Baptist Church Gray & Sons Ivor Veterinary Clinic Rivers Mill Newsoms Storage ACP Wetland Mitigation



Current Plan Review/On Hold/Upcoming Projects

March 2019

- McDonald's Improvements
- Hayden Village
- SPS Road Improvements
- Belmont Peanuts
- Oollar General Capron
- Verizon Cell Tower
- Penviva Plant Expansion
- Chip's Transit Parking Lot
- Woodard Building
- Hancock Peanuts Demo
- PRTI Tire Recycling
- SA Gym Addition



PROJECT STATUS REPORT: Franklin - Southampton County (Environmental Services Division)

REPORTING MONTH: FEBRUARY 2019

CUP/Site Plan Revieved Date	Project Title	Project Address	Owner/Applicant Name	Site Plan under Review	Bldg Permit Issued	LD Permit Issued	Total Disturbed Acreage	Design/Inspection Comments
CITY OF	FRANKLIN:	ktoresa gerargidas.		TALLES EN			ng kata	NAME OF THE PARTY
8/25/2017	Back Church Course for Bldg	130 Lakeview Road	Pool Charle Window House	Complete	No	Yes	1.03	ESD approved site plan 8/25/2017 and issued Land Disturbing Permit on 9/20/2017. Crowder and White Contractors are 90% complete with site work. Prepared pad foundation. Bldg plans approved-contractor foundation and framing work completed. Interior construction underway. Performing E &
	Rock Church - Gymnasium Bldg	130 Lakeview Road	Rock Church/Kimley Horn	Complete	NO	res	1.03	S Control Inspections as required. plan design with Community
11/29/2017								Development Staff on 11/29/2017. Received site plans and drainage computations and site plan review application on December 8, 2017. Performed first site plan review on 12/29/2017. Project review meeting with CD and Public Works Depts on 2/27/2018. Recieved revised site plans on June 1, 2018. Recieved fourth site plan review on 7/19/2018. Developer continued with site redesign on 10/11/2018 for budget purposes. Revisions underway on complete Construction Phasing Plan to secure the Temporary CO. Contacted Luna Development Services early February 2019 and stated they will commence with site work in 30 days. PROJECT
	Hayden School (Site design)	Franklin, Virginia	Hoggard-Eure Associates	2nd Submittal	No	No	1.97	ON HOLD NO CONSTRUCTION
/11/2019								Received site plans, plan review application w/fees and stormwater
New Project	Verizon Cell Tower	Franklin, Virginia	Clark Nexen Engineers	1st Submittal	No	No	0.65	management report

	PROJECT STATUS REPORT: Franklin - Southampton County (Environmental Services Division)										
	nice north endance we stoke the second	RE	PORTING MONTH: FEBR	JARY 2019			168 F-10	1500年1000年100日本年16日 Well			
7/17/2018	McDonalds-Site Improvements	Franklin, Virginia	Core States Group	Yes	No	No	0.055	Preliminary site plan submittal for alterations to existing handicap parking and building sidewalk for compliancy with federal ADA federal regulations. Proceeding with reconstruction design of access road. Site plan approved on 9/28/2018. Awaiting contractor selection by McDonalds/Design consultant-Revised project start date from March 2019 to September 2019.			
SOUTHA	AMPTON COUNTY:			Grand to			MESTA	Proposed Mini Seir Storage Building.			
4/25/2018	Mini Self Storage Building	Newsoms, Virginia	S.V. Camp, L.S.	Complete	No	No	0.8	Received site plans on April 25, 2018 and returned First submittal review comments on May 9, 2018. Received second submittal plan set on 6/8/2018 for review. Complete site plan review. Awaiting surety bond and LD Permit application. Issued the LD permit on 9/27/2018. PROJECT ON HOLD BY OWNER No further construction work performed as of this date.			
11/26/2018 New Project	Dollar General Store (New Store)	Capron, Virginia	Summit Design and Engineering	1st Submittal	No	No	2.55	Proposed Retail Commercial Bldg Project in the Town of Capron on Old Lamb Road and Route 58. Forwarded site plan review comments to Summit Design on 12/20/2018. Design Engineer is preparing to re-submit revised plans based on County Plan review comments from 12/2019. Recieved second plan submittal on 2/25/2019			
	Enviva Pellet Processing Expansion Project	Southampton County, Virginia	Kiewit	1st Submittal	No	No	19.58	Proposed plant expansion project in the Southampton Indutrial Authority on Rose Valley Road. Completed Site plan and Stormwater Managemnt Plan reviews. Conducted conference call with design engineer on February 2019 to resolve stormwater design. Awaiting the site plan and stormwater management report resubmittal in late February 2019. Conditional plan approval on 2/26/2019 waiting on plan submittal.			
1/15/2019	Woodard Property	Southampton County, Virginia	Jeff Robinson and Associates	lst Submittal	No	No	0.64	Performed site plan review comments on 1/15/2019 and received second submittal on 2/12/2019. F-S Comm Development-ESD addressing redesign requests from consultant engineer. Waiting for resubmittal of site plan with modifications per Engineers request.			

	PROJ	ECT STATUS REPORT:	Franklin - Southamp	oton County (Envi	ronmenta	l Services	Division)	
			EPORTING MONTH:	FEBRUARY 2019		SERVICE		
9/27/2017	Rivers Mill Dam/Site Remediation	Capron, Virginia	Kimley Horn	Complete	None	None	3.98	Remediation plan previously reviewed and approved by the USACOE. Kimley Horn submitted plans to COF-CD 7/17/2017 for review. Site plans resubmittal to COF-ESD on 9/6/2017 for approval. Property owner was issued the LD permit on 10/2/2018. On-site pre-construction meeting on 10/15/2018. Performed several site inspections and contractor completed the initial work for 2018. Awaiting the Phase 2 in the Spring of 2019 by the
2/11/2019	Belmont Peanuts	Capron, Virginia	Kimley Horn	1st Submittal	None	None	4.7	Department of Forestry. Environmental Services Division (EST2) met with the design consultant in City Hall on 1/9/2019 and onsite on 1/15/2019 to discuss site design, construction schedule and plan review requirements. ESD will meet with design teem again on 2/20/2019 to discuss site plan review comments and possible site redesign options (Value engineering) in City Hall at 2:30pm. Recieved second submittal on 3/7/2019 waiting on SWPPP, surety bond and LD App with
11/20/2017	Newsome Volunteer Fire Department Bldg Addition	Newsome, Virginia	Kimley Horn	Complete	No _	Yes	0.27	Approved site plan and issued LD Permit on 11/20/2017. Site contractor excavted bldg addition area to prep for pad foundation and parking lot near front of project. Contractor completed building pad and building addition. Proceeding with completing interior work and exterior paving.
10/22/2018	Southampton Academy	Courtland, Virginia	Kimley Hom	1st Submittal	No	No	0.8	10/22/2018 and second plan submittal 1/1/2019. The site plan is conditionally approved and the design consultant/developer is preparing to secure the surety bond and land disturbance permit. Developer secured the LD permit on 3/11/2019 and ESD sent Surety Bond request on SHC Attorney on 3/11/19

	PROJ	ECT STATUS REPORT: F	ranklin - Southampton C	ounty (Env	ironmenta	Services	Division)	
		RE	PORTING MONTH: FEBR	JARY 2019	nsances, Haq	Y N R D K WE	oranicuese.	
11/30/2017	Capron Volunteer Fire Department	Capron, Virginia	TAM Consultants	Complete	No	Yes	1.76_	Approved site plan and issued LD Permit on 11/30/2017. Forwarded approved plan and LD Permit to Chief V. Francis for additional processing. No sitework activity to date. Contractor preparing the footing and pad for rebar installation. Placed concrete foundation/Erected the building framing and outer fascia panels and roofing. Interior construction work progressing. Minor site work and final stabilization required. Performing E & S Control Inspections as required.
10/18/2018	Dominion Energy Roadway Improvement at Southampton Power Station	Southampton County	Golder Associates, P.C.	Complete	No	No	0.5	submittal 1/31/2019. Site plan is approved. Site work needs to be completed during the plant closure. Land Disturbance permit was issued in advance of power plant closure to ensure no delays occurred with respect to plant operations. Dominion Energy is preparing to send COF a separate check for E & S Control Inspection fees \$100.00. PROJECT ON HOLD by Dominion Energy
1/24/2018	Ivor Veterinary Clinic	Ivor, Virginia	MSA, P.C.	Complete	No	No	1.97	Construction of proposed Veterinary Clinic on Route 460 with Wet Pond/Dry hydrant in rear. Received first submittal on 1/24/2018; Second submittal on 2/28/2018 and third submittal on April 3, 2018 to address the Town water operator comments. Site plan approval May 21, 2018. Awaiting surety bond, Issued the LD permit and Construction DEQ coverage letter on 9/21/2018, Pre- Construction meeting on 9/28/2018. Site work commenced on 10/10/2018. Contractor installed proposed water line, driveway culvert at Route 460 and backfilled around building foundation. Performing E & S Control/SWPPP Inspections as required.

	PROJECT STATUS REPORT: Franklin - Southampton County (Environmental Services Division)										
		Meiner Meiner Re	PORTING MONTH: FEBRU	JARY 2019		WENDERSON					
	Gray & Sons Construction - Equipment Building	17437 Johnsons Mill Road	S.V. Camp, L.S.	Complete	No	Yes	0.8	Received first plan submittal on 6/13/2018. Proposed Equipment building to used for equipment maintenance in the contractor laydown yard. Site plan approved. schedule pre-construction meeting with contractor Issued LD Permit on 7/3/2018. Foundation and exterior walls have been erected additional site work is progressing. Interior work is ongoing. Minor delys in completing sitework. Performing E & S Control Inspections as required.			
11/27/2018	Wetland Mitigation Project - Chernohaka ACP Project	Southampton County Industrial Park	Alliance Consulting, Inc.	_ No	No	No	42	Wetland Mitigation Project in the Southampton County Industrial Park - Project will support the Atlantic Coast Pipeline wetland credit requirement. Met with designer and contractor on 2/13/19 to discuss finalizing the site design and instruct the contractor to provide additional soil blanket matting on berms. Performing E & S Control/SWPPP Inspections as required.			
5/9/2018	Rising Star Baptist Church	30277 Little Texas Road	Vernon Kee/S.V. Camp, L.S.	Complete	Yes	Yes	0.96	Completed site plan review 6/2018. Issued Land disturbance permit on June 21, 2018. Contractor proceeding with sitework/E&S control plan as per the approved site plan. Contractor completed building foundation, walls and roof. Proceeding with interior work. Performing E & S Control Inspections as required. Contractor resuming completion of site work.			
2/27/2017	Southampton Solar Substations	Southampton County	Signal Energy, LLC	Complete	No	Yes	16	Site stabilized. Costruction management trailers being removed as project nears completion. Both substation construction are complete and generating power. Landscaping and minor E & S Control issues remain. Closed out the DEQ Construction General Permit on Nomber 19, 2018. No further inspections are required. Released the surety bond on January 31, 2019. Wetland creation complete in 3/2019. Proceeding with final stabilization and wetland grass planting during week of 3/15/2019			

	PRO	JECT STATUS REPORT	Γ: Franklin - Southampto	n County (Envi	ronmenta	l Services	Division)	
			REPORTING MONTH: FE	BRUARY 2019	- FILE STATE OF THE STATE OF TH			ME TO BE FUEL TO A STATE OF THE
3/30/2017	Southampton Solar POD A	Southampton County	Signal Energy, LLC	Complete	Yes	Yes	340.54	Solar Panel construction complete. Permanent seeding complete - 100% coverage All silt fencing has been removed in POD A1 and A2. Super silt fencing remains in POD A3 and A4. Released additional Super Silt Fencing and CRAFS in POD A3 on 2/15/2019.
4/3/2017	Southampton Solar POD B	Southampton County	Signal Energy, LLC	Complete	Yes	Yes	207.53	Solar Panel construction complete. Permanent seeding complete. Landsaver Environmental is performing additional seeding and stabilization work on the major slopes in POD B1 and B2. Silt fence removal was approved in limited areas in PODS B1, B2 and B3. Signal energy has contracted with Custom Seeding to perform remediation work in POD B1 in advance of DEQ site visit on 2/27/2019.
5/5/2017	Southampton Solar POD E	Southampton County	Signal Energy, LLC	Complete	Yes	Yes	356.87	Grading and Clearing and Grubbing Operations completed. E & S Control measures in place. Panel construction complete. Silt fence removal was approved in limited areas of POD E1, E2, and E4. Contractor performing additional site stabilization in sloped areas-Nansemond Contracting. Signal Energy/Sukut Construction performing punch list items from Dominion Energy.
5/5/2017	Southampton Solar POD F	Southampton County	Signal Energy, LLC	Complete	Yes	Yes	68.14	Grading and Clearing and Grubbing Operations completed. E & S Control measures in place. Panel installation complete. Additional seeding and silt fencing removal approved. Site walkdown performed on May 4, 2018. Preparing for SWPPP closeout by Dominion Energy. Received approved Notice of Termination from DEQ on 12/28/2018. No further site inspections are required. The surety bond was released on January 31, 2019.

	PROJ	ECT STATUS REPORT: F	ranklin - Southampton C	ounty (Env	ironmenta	al Services	Division)					
是原門的	REPORTING MONTH: FEBRUARY 2019											
5/22/2017	Southampton Solar POD D	Southampton County	Signal Energy, LLC	Complete	Yes	Yes	26.76	Minor grading and seeding operations needed. E & S Control measures in place. Panel installation is complete. Contractor is re-seeding the entire area. Additional silt fencing was approved for removal. Site walkdown was performed May 4, 2018. Contractor nearing completion after performing additional E & S Control repairs. Signal Energy/Suku Construction performing punch list items from Dominion Energy. Received the DEQ Letter for Notice of Termination on 3/4/2019.				
5/22/2017								Grading and seeding operations needed. E & S Control measures in place. Panel installation complete. Contractor is performing additional work on stone flumes and regrading slopes. Landsaver Environmental is performing additional seeding and stabilization work on the major slopes near wetlands. Signal Energy/Sukut Construction performing				
	Southampton Solar POD C	Southampton County	Signal Energy, LLC	Complete	Yes	Yes	22.6	punch list items from Dominion En				

DELINQUENT MEALS & LODGING TAX REPORT AS OF MARCH 18 2019

(DUE FEBRUARY 20 2019)

MEALS TAX

BUSINESS NAME:	MONTH DELINQUENT:	TOTAL MONTHS
CORNER OF SOUTH	JANUARY 2019	1
MAN MARKET	JANUARY 2019	1

LODGING TAX

BUSINESS NAME:	MONTH DELINQUENT:	TOTAL MONTHS

ALL LODGING TAX RETURNS ARE CURRENT

CITY OF FRANKLIN

SUMMARY OF BUSINESS LICENSE, MEALS TAX, LODGING TAX & CIGARETTE TAX FOR TAX YEAR BEGINNING JULY 1, 2018 & ENDING JUNE 30, 2019

REPORT MONTH FEBRUARY 2019

BUDGETED

A.	В	USINESS LICENSE FOR THE MONTH	\$918,000	\$ 418,736.37
	1.	PREVIOUSLY REPORTED		214,415.41
	2.	TOTAL ISSUED TO DATE		633,151.78
B.	M	EALS TAX FOR THE MONTH	\$1,480,000	\$ 117,157.42
	1.	PREVIOUSLY REPORTED		845,429.34
	2.	TOTAL ISSUED TO DATE		962,586.76
C.	L	ODGING TAX FOR THE MONTH	\$160,000	\$ 9,996.29
	1.	PREVIOUSLY REPORTED		90,986.06
	2.	TOTAL ISSUED TO DATE		100,982.35
D.	C	GARETTE TAX FOR THE MONTH	\$280,000	\$ 17,354.88
	1.	PREVIOUSLY REPORTED		189,093.12
	2.	TOTAL ISSUED TO DATE		206,448.00
		** YEAR TO DATE TOTAL OF AL	L CATEGORIES **	\$ 1,903,168.89

BRENDA B. RICKMAN
COMMISSIONER OF THE REVENUE

New Business Up-date February 2019

Business Name	Location	Contact Info	Type of Service
Everett LLC/Suave Everett/Owner	907 Pretlow Street Franklin, Virginia 23851	757-304-2595	Online Sales
Tidewater Lawn Solutions LLC/Justin Norris/Owner	112 Verna Street Franklin, Virginia 23851	757-510-0732	Lawn Service
Robert Davis	1339 Clay Street Franklin, Virginia 23851	757-653-7918	Janitorial Service
Steve Payne	210 South Main Street Franklin, Virginia 23851	757-556-1766	Farmers' Market

Franklin Department of Parks And Recreation March 2019 Athletics



Sun	Mon	Tue	Wed	Thu	Fri	Sat
					1	2 Youth Basketball Game 9AM-12PM @ JPK Gym
3	4 Youth Basketball Practice @6PM @ SPM	5	6	7	8	9 Youth Basketball Championship Game 9AM-12PM @ JPK Gym
10 Youth Bowling League 2PM @Bowling Alley	11 Youth Basketball Practice @6PM @ SPM	12	13	14	15	16 Youth Basketball Championship Game 9AM-12PM @ JPK Gym
17	18	19	20	21	22	23
24 Franklin Panthers County League Starts	25 Youth Basketball Banquet 6PM	26	27	28	29	30 DTMF Ball league starts Armory Field @9AM
31						

	А	В	С	D	Е	F	G	Н	I	K	L
1				Franklin Departr	nent of Parks	& Recrea	ition				
2					Feb-19						
3	Athletics	•							<u> </u>		
4	YG Baske	tball Pract	ices (M	londay)	40			Mo	nthly Chart		
5	YG Baske	tball Game	e(Satur	day)	200				,		
6	Paul D. So	oftball			150			4000 ———			
7	Franklin H	High Schoo	l Practi	ices	100			3500 ———			
8	Total				490			3000 ———			
9								2500 ———			
10								2000 ———			
11	Aikido				40			1500 ———— 1000 ————			
12	Pool Club)			150			500			
13	Domino (Club			150			0			
14	Open Rec	reation			1000			Cover 3	Senior Volunteers	Total	
	Pinocle				40			Feeding	g Citizens		
		uth Empo			0						
	1	and Readir	ng Prog	ram	20						
	Bid Wiz				70						
		am Practio			175						
		wellness co	alition		40			Special Activity			
	Senior Dr				20			Boys & Girls club Bi		46	
		odeling Cla	ass		5			Boys & Girls club Bi	lack History Day #2	38	
	Total				1,710			Arts and Crafts		11	
24								Valentines Day Bing		17	
	Cover 3 F	eeding						Black History Movie		14	
	Snacks				40			Senior Black Histor	y Fashion Show	135	
	Dinners				0			Total		261	
	Total				40						
29								Athletics		490	
30	_	ity Meetin	gs		200			Program		1,710	
31	Total				200			Community Meeting	ngs	200	
32								Special Activity		261	
33	Social Me	edia -Face	book cl	licks	1000			Social Media -Face	book	1,000	

	Α	В	С	D	Е	F	G	Н	l	K	L
34	Total				1000			Cover 3 Feeding		40	
35								Senior Citizens		500	
36	Senior Cit	tizens			500			Volunteers		142	
37	Total				500			Total		4343	
38											
39											
40					# Vol	# Days	Total				
41	Open Rec	reation			2	24	48				
42	YG Baske	tball Volur	nteers		20	4	40				
43	YG Praction	ces			1	15	15				
44	Senior Bla	ack History	/ Fashic	n Show	15	1	15				
45	Bid Whiz				2	4	8				
46	Karate				4	4	16				
47	Total						142				
48											



Franklin Department of Parks and Rec March 2019



Program Specialist: Sammara Bailey

Mon	Tue	Wed	Thu	Fri	Sat
				1 10AM-2PM Senior Services 5:30PM-6:30PM Junior Youth Empowerment 7PM-8PM Aikido	2 10AM-4PM Open Recreation 9:30AM Deltas Teen Summit @9AM
4 10AM-2PM Senior Services 3PM-6PM Feeding Program 2PM-6:30PM Open Recreation	5 10AM-2PM Senior Services 3PM-6PM Feeding Program 2PM-6:30PM Open Recreation 5:30-7:30PM Karate AOT: Bingo	6 10AM-2PM Senior Services 3PM-6PM Feeding Program 2PM-6:30PM Open Recreation Bid Whiz 7PM	7 10AM-2PM Senior Services 3PM-6PM Feeding Program 2PM-6:30PM Open Recreation	8 10AM-2PM Senior Services 5:30PM-6:30PM Junior Youth Empowerment 7PM-8PM Aikido	9 9:30-12:30PM Ministers Conference 10AM-4PM Open Recreation
11 10AM-2PM Senior Services 3PM-6PM Feeding Program 2PM-6:30PM Open Recreation	12 10AM-2PM Senior Services 3PM-6PM Feeding Program 2PM-6:30PM Open Recreation 5:30-7:30PM Karate	13 10AM-2PM Senior Services 3PM-6PM Feeding Program 2PM-6:30PM Open Recreation Bid Whiz 7PM AOT: Art s & Crafts	14 3PM-6PM Feeding Program 2PM-6:30PM Open Recreation	15 10AM-2PM Senior Services 5:30PM-6:30PM Junior Youth Empowerment 7PM-8PM Aikido Happy St. Patrick's Day Party !!! @5:30PM	16 10AM-4PM Open Recreation
18 10AM-2PM Senior Services 3PM-6PM Feeding Program 2PM-6:30PM Open Recreation	19 10AM-2PM Senior Services 3PM-6PM Feeding Program 2PM-6:30PM Open Recreation 5:30-7:30PM Karate Franklin Wellness Coalition 11AM	20 10AM-2PM Senior Services 3PM-6PM Feeding Program 2PM-6:30PM Open Recreation Bid Whiz 7PM	21 10AM-2PM Senior Services 3PM-6PM Feeding Program 2PM-6:30PM Open Recreation Chip and Dip Day 5:30PM	22 10AM-2PM Senior Services 5:30PM-6:30PM Junior Youth Empowerment 7PM-8PM Aikido	23 10AM-4PM Open Recreation
25 10AM-2PM Senior Services 3PM-6PM Feeding Program 2PM-6:30PM	26 10AM-2PM Senior Services 3PM-6PM Feeding Program 2PM-6:30PM Open Recreation 5:30-7:30PM Karate Air Hockey Challenge @5:30PM	27 10AM-2PM Senior Services 3PM-6PM Feeding Program 2PM-6:30PM Open Recreation Bid Whiz 7PM AOT: Arts & Crafts	28 10AM-2PM Senior Services 3PM-6PM Feeding Program 2PM-6:30PM Open Recreation	29 10AM-2PM Senior Services 5:30PM-6:30PM Junior Youth Empowerment 7PM-8PM Aikido	30 10AM-4PM Open Recreation



CITY CLIPS

March 2019

www.franklinva.com

IMPORTANT DATES TO REMEMBER:



Daylight Saving Time 3/10 Spring Begins 3/20

2019 City Business License Applications have been mailed and are due March 1, 2019 with payment. If you have any questions, please call Marcy Wiggins at 562-8547 in the Commissioner of the Revenue's Office.

State Income Tax Forms for 2018 are being printed and were delayed due to the federal tax reform. The Commissioner of the Revenue's Office will have a limited number of forms and instructions available in a few weeks.

- The Franklin Cruise In Grand Finale, Vintage Fair, and Automotive Swap is scheduled for April 27th in Downtown Franklin. This event is free and open to the public.
- The Franklin Garden Club Tour is scheduled for April 27th. Tickets are available from the Franklin Southampton Chamber of Commerce and a number of local businesses.



SPRING Amnesty Week

The City of Franklin Department of Public Works and The Department of Community Development are pleased to announce that they have declared **April 1-5**, **2019**, as **Spring Amnesty Week**. In an effort to assist **City** residents in a major spring cleaning, these days are set aside by the City to allow resident owners and tenants (*current city of Franklin trash customers only*) a temporary pardon to rid properties of unsightly accumulations of trash, junk and debris without cost to residents for pickup and removal.

The following items may be placed at the curb for pickup on April 1 2,3,4, and 5 ON YOUR REGULAR TRASH DAY.

- Unused objects from your yard such as lawnmowers, containers, old tires, etc.
- Unused objects from your home such as appliances, furniture, TV's, etc.
- Unused deteriorated building materials and firewood.

Any items placed at curbside should be left in neat piles adjacent to the street. Please be mindful of obstructions when placing those items to allow for safe collection by our crews. Obstructions can be parked vehicles, power poles, overhead utility lines, mailboxes, fire hydrants, signs, trees or hedges, or any fixed object that interferes with the safe collection of the items placed at curbside.

<u>Caution:</u> No demolition debris, trees over 6" in diameter, lot-clearing materials, paint or other hazardous materials will be collected. Limbs must be cut to ordinance lengths (4" long) and piled neatly at curbside. Please call 757-562-8564, if you are in doubt about any items before placing them at the curb.

I tems not available for pickup by the City, may be carried to the SPSA Transfer Station on Route 671 (General Thomas Hwy) Phone Number is 757-420-4700 ext. 527.

For further information contact Franklin Public Works at 757-562-8564

FALL Amnesty Week

October 7-11, 2019

It's March of Dimes Bar-b-q Time!!!

he Department of Community Development will be having its annual bar-b-q sale to raise money for the March of Dimes. The bar-b-q will be available for purchase and pick-up on <u>Friday</u>, <u>March 29</u>, <u>2019</u>, at lunch time at City Hall. We are also taking orders in advance of the sale. The cost of the bar-b-q is \$8.00/lb.

Please call a Community Development team member at 562-8501 or email sbaker@franklinva.com and place your order.

Thanks for your support.


Featuring Mr.

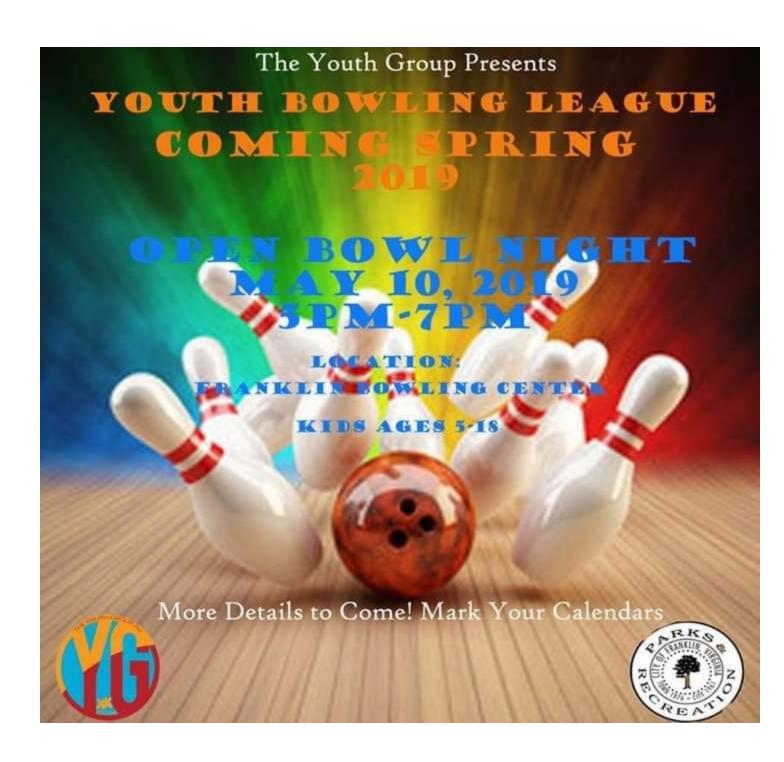
















For FCPS SPORTS SCHEDULES, please visit: http://www.tririversdistrictva.org/g5-bin/client.cgi?G5genie=302&school_id=4

ONE ORGANIZATION - TWO LEAGUE OPPORTUNITIES





DOWN THE MIDDLE FOUNDATION IS EXCITED TO ANNOUNCE TWO LEAGUE OPPORTUNITIES FOR KIDS TO PLAY BASEBALL AND SOFTBALL IN THE SPRING OF 2019! MUSTANG, BRONCO, 10U, 13U & 16U WILL PLAY IN THE SOUTHAMPTON COUNTY LEAGUE.

MUSTANG BASEBALL

BOYS, AGES 9-10

\$50 BY 2/1/2019

BRONCO BASEBALL

BOYS, AGES 11-12

\$50 BY 2/1/2019

SOFTBALL

GIRLS, AGES 10-16 10U, 13U, 16U \$50 BY 2/1/2019

TEE BALL

BOYS & GIRLS, AGES 4 -6 \$50 BY 2/1/2019

COACH PITCH BASEBALL

BOYS, AGES 7-8

\$50 BY 2/1/2019

COACH PITCH SOFTBALL

GIRLS, AGES 6-8

\$50 BY 2/1/2019

REGISTER @ DTMIDDLE.ORG // MORE INFO @ 757-653-4151



Parks and Recreation Activity of the Week

March 2019



Shamrock Bingo & Prizes
March 5, 2019
Tuesday @5:30 PM

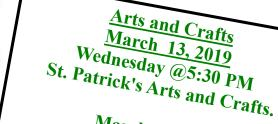


Air Hockey Challenge March 26, 2019 Tuesday @5:30PM



1st place and 2nd place prizes



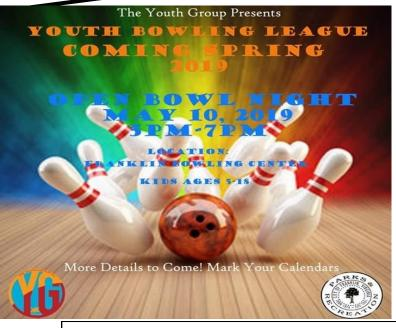


March 27,2019 Wednesday @5:30 PM Spring Arts and Crafts

Chip & Dip Day Wednesday, March28, 2019 Thursday @5:30PM



Chip & Dip Day



St, Patrick's Day Party March 14, 2019 Wednesday @5:00 PM



St. Patrick's Day we will have music, games, crafts, candy and light refreshments.

*For any Information regarding the Activity of the Week please contact: Sammara Bailey at 757-562-2475 All events are free of admission & held at the Dr. Martin Luther King Center

ONE ORGANIZATION - TWO LEAGUE OPPORTUNIT





TEE BALL COACH PI

DOWN THE MIDDLE FOUNDATION IS EXCITED TO ANNOUNCE T LEAGUE OPPORTUNITIES FOR KIDS TO PLAY BASEBALL AND SOFTBALL IN THE SPRING OF 2019! MUSTANG, BRONCO, 10U, 13U WILL PLAY IN THE SOUTHAMPTON COUNTY LEAGUE.

MUSTANG BASEBALL

BOYS, AGES 9-10

\$50 BY 2/1/2019

BRONCO BASEBALL

BOYS, AGES 11-12

\$50 BY 2/1/2019

SOFTBALL

GIRLS, AGES 10-16 10U, 13U, 16U \$50 BY 2/1/2019

TEE BALL

BOYS & GIRLS AGES 4-6 \$50 BY 2/1/2019

COACH PITCH BASEI

BOYS, AGES 7-

\$50 BY 2/1/2019

COACH PITCH SOFTI

GIRLS, AGES 6-

\$50 BY 2/1/2019

Down the Middle Joundation Presents... The 1st Annual March 2, 2019 PAUL D. CAMP **COMMUNITY COLLEGE** WORKFORCE DEVELOPMENT CENTER Registration Deadline 2/15 to receive a t-shirt Grades 8th - 12th 9 am - 1 pm Registration @ 8:00 am Speakers - Food - Fun **4 DYNAMIC SESSIONS!**

REGISTER @ WWW.DTMIDDLE.ORG

REGISTER @ DTMIDDLE.ORG // MORE INFO @ 757-653-



FOR MOTHERS AND DAUGHTERS, FATHERS AND DAUGHTERS, FATHERS AND DAUGHTER OR DAUGHTER AND SONS.

REGISTER @ WWW.CAMP25.ORG FOR MORE INFORMATION CALL 757-653-1667

	А	В	С	D	Е	F	G	
1			Frankli	n Power	& Light			
2				ouble Ca				
3		February 1, 2019 to February 28, 2019						
4		rebru	ui y 1, 20	15 (6) (.	1 441 7 20	, 2013		
-	Date:	Tuesday - 2/5/	'19					
	Location:	900 Armory Di						
7	Time first call came in:	,						
8	Actual Time of Outage:	1:40pm						
9	Power restored:	3:10pm						
10	Response time:	Planned outag	e					
11	Problem:	Disconnect po	wer - trans	fer service	to new pole			
12	# of customers effected:	1						
13								
14	Date:	Thursday - 2/7	//19					
15	Location:	408 Bogart Str	eet					
16	Time first call came in:							
17	Actual Time of Outage:	2:00pm						
18	Power restored:	10:30am - 2/1	2/19					
	Response time:	Planned outag						
	Problem:	Disconnect se	rvice - cont	ractor work	ing on hous	е		
21	# of customers effected:	1						
22								
_	Date:	Thursday - 2/1						
_	Location:	1217 Cvarrsvil	le Highway					
_	Time first call came in:	6:30pm						
	Actual Time of Outage:							
-	Power restored:							
_	Response time:	35 minutes						
	Problem:		g - did not w	ant power	cut off - che	ck tomorrow m	orning	
-	# of customers effected:	1						
31								
—	Date:	Friday - 2/15/1						
	Location:	1217 Cvarrsvil	le Highway					
	Time first call came in:	0.00						
	Actual Time of Outage:	9:30am						
	Power restored:	9:45am						
	Response time: Problem:	Planned outag		and cocond	ami connoct	ion		
	# of customers effected:	Disconnect po	wer - repla	cea secona	ary connect	IOH		
	# or customers effected:	1						
40	Date:	Sunday - 2/24/	/10					
	Location:	845 Clay Stree						
-	Time first call came in:	9:00am	ι					
_	Actual Time of Outage:	J.UUdIII						
	Power restored:	11:30						
43	rower restored.	11.30						

	А	В	С	D	Е	F	G
46	Response time:	20 minutes					
47	Problem:	Partial power	- problem i	n meter bas	se		
48	# of customers effected:	1					
49							
50	Date:	Wednesday - 2	2/26/19				
51	Location:	504 Lincoln Av	enue/				
52	Time first call came in:	8:47am					
53	Actual Time of Outage:						
54	Power restored:						
55	Response time:	12 minutes					
56	Problem:	No power - cu	stomer side				
57	# of customers effected:	1					

CITY OF FRANKLIN WATER SYSTEM CHLORINATION REPORT

Feb-19

	Pretiow	Hunterdale.	Armory Dr	Public Works	Cypress Ave	Trail Road	2nd Ave
	Well#6	Well #7	Dist. Sys	Dist. Sys.	Dist. Sys.	Dist. Sys.	Dist. Sys.
	Cl2 Res.	CI2 Res.	CI2 Res.	CI2 Res.	Ci2 Res	Cl2 Res	CI2 Res.
Date	Mg/I	Mg/l	Mg/I	Mg/I	Mg/I	Mg/l	Mg/I
1	0.88	0.84	0.53	0.58	0.48	0.53	0.38
2	0.81	0.69	0.42	0.46	0.38	0.46	0.35
3	0.83	0.69	0.45	0.43	0.53	0.44	0.32
4	0.98	0.81	0.53	0.51	0.47	0.52	0.38
5	1.01	0.79	0.38	0.56	0.44	0.50	0.33
6	0.97	0.81	0.44	0.52	0.53	0.49	0.32
7	0.86	0.79	0.57	0.50	0.42	0.49	0.30
8	0.98	0.78	0.27	0.40	0.43	0.49	0.25
9	0.85	0.57	0.44	0.46	0.31	0.43	0.25
10	0.85	0.72	0.37	0.42	0.37	0.43	0.21
11	0.94	0.83	0.43	0.49	0.43	0.49	0.33
12	0.80	0.79	0.45	0.48	0.42	0.46	0.33
13	0.95	0.79	0.56	0.53	0.45	0.48	0.37
14	0.94	0.79	0.50	0.53	0.52	0.47	0.34
15	1.00	0.79	0.51	0.54	0.46	0.49	0.37
16	0.90	0.86	0.50	0.57	0.40	0.49	0.36
17	0.81	0.81	0.54	0.54	0.43	0.46	0.33
18	1.00	0.82	0.49	0.52	0.45	0.47	0.37
19	0.92	0.81	0.43	0.59	0.53	0.48	0.35
20	0.86	0.79	0.52	0.50	0.46	0.50	0.33
21	1.00	0.82	0.46	0.52	0.54	0.51	0.32
22	0.85	0.86	0.46	0.49	0.48	0.51	0.41
23	0.84	0.70	0.34	0.49	0.38	0.43	0.28
24	1.03	0.73	0.33	0.39	0.42	0.44	0.36
25	0.92	0.87	0.35	0.36	0.49	0.54	0.31
26	0.95	0.87	0.38	0.51	0.51	0.54	0.27
27	1.03	0.88	0.43	0.51	0.51	0.54	0.34
28	0.79	0.77	0.45	0.52	0.45	0.53	0.27
	*						

WOLF	orm W-2 (3-80)		COMMON	WEALT	H OF VIRGINIA		Year _2019	
	Form GW-6 (3-80)	GROUNI			E AND USE REP	ORT	MONTH FE	
	***	State Department of	Health and Stat	te Water	Control Board		Quarter 1	2 3 4
Water :	Source:	Public. Send copy of re	eport to Regiona	al State W	ater Control Board Offi	ce and	(Cir	rcle One)
X_	Well(s)	Regional State Health	Department Offi	ice			Cor	unty/ City
	Spring(s)	Industrial. Send copy of	of report to Region	onal State	Water Control Office		City o	of Franklin
	Wells and Spring(s)	Other. Send co	py of repo	ort to Regional State W	ater Control Board O	ffice	
Name (of Waterworks			Name n	of Operator <u>Steph</u>	en W. Watson		
	of Franklin				/ Title <u>Utility Sup</u>		- 0	
	Same	.%			re Solo un		19	
	P. O. Box 1	79			n Served (Public) 9,0			
	100 00 00	none_(757)562-856			nnections (Public) 3,		_	
. composet ver	62000 000 00 EX 70	10 704° 00 30000 00 1 10 000000 0		Operation	Permit Number (public	3620350	79	
Type of	use: Public X Ir	ndustrial Other ((Specify)					
lf meas	urements are for a sing	gle-meter field reading,	list wells include	ed in field				
		Owner No			Owner			
	ACCUMULATE OF The Control of the Con	Owner No		Salar on Assassa	Owner	57 (1850 F 180 -		
S	WCB No.	Owner No	swc	CB No	Owner	No		
Meter r	eadings are in	Galions	_(gallons, 1000	's of gallo	ens, cubic feet, etc.)			
					7		200 - 2 - 2 - 2 - 2 - 2	¥g
SWCB	No Ov	ner No.	# 4 Well	· ·		····		
CAACD		Control Account						
	Months Reading			Date	Meter Reading*	Gal. Used	Water Leve	****
Last	Months Reading	49,600,000		Date 16	Meter Reading*		Water Leve	1 ****
Last					Meter Reading*	Gal. Used 0	Water Leve	enna
Last Date	Months Reading	49,600,000 Gal. used		16	Meter Reading*	0	Water Leve	****
Last Date	Months Reading	49,600,000 Gal. used 0		16 17	Meter Reading*	0	Water Leve	****
Last Date 1 2	Months Reading	49,600,000 Gal. used 0 0		16 17 18	Meter Reading*	0 0 0	Water Leve	****
Last Date 1 2	Months Reading	49,600,000 Gal. used 0 0 0		16 17 18 19	Meter Reading*	0 0 0	Water Leve	****
Last Date 1 2 3	Months Reading	49,600,000 Gal. used 0 0 0		16 17 18 19 20	Meter Reading*	0 0 0 0	Water Leve	****
Last Date 1 2 3 4 5	Months Reading	49,600,000 Gal. used 0 0 0 0		16 17 18 19 20 21	Meter Reading*	0 0 0 0 0	Water Leve	****
Date 1 2 3 4 5	Months Reading	49,600,000 Gal. used 0 0 0 0 0 0		16 17 18 19 20 21 22	Meter Reading*	0 0 0 0 0 0	Water Leve	****
Date 1 2 3 4 5 6 7	Months Reading	49,600,000 Gal. used 0 0 0 0 0 0 0		16 17 18 19 20 21 22 23	Meter Reading*	0 0 0 0 0 0	Water Leve	****
Date 1 2 3 4 5 6 7 8	Months Reading	49,600,000 Gal. used 0 0 0 0 0 0 0 0 0		16 17 18 19 20 21 22 23 24	Meter Reading*	0 0 0 0 0 0 0	Water Leve	****
Date 1 2 3 4 5 6 7 8 9	Months Reading	49,600,000 Gal. used 0 0 0 0 0 0 0 0 0 0 0		16 17 18 19 20 21 22 23 24 25	Meter Reading*	0 0 0 0 0 0 0 0	Water Leve	****
Date 1 2 3 4 5 6 7 8 9 10	Months Reading	49,600,000 Gal. used 0 0 0 0 0 0 0 0 0 0 0 0 0		16 17 18 19 20 21 22 23 24 25 26	Meter Reading*	0 0 0 0 0 0 0 0	Water Leve	****
Date 1 2 3 4 5 6 7 8 9 10 11	Months Reading	49,600,000 Gal. used 0 0 0 0 0 0 0 0 0 0 0 0 0 0 0 0 0 0		16 17 18 19 20 21 22 23 24 25 26 27		0 0 0 0 0 0 0 0	Water Leve	****
Last Date 1 2 3 4 5 6 7 8 9 10 11 12	Months Reading	49,600,000 Gal. used 0 0 0 0 0 0 0 0 0 0 0 0 0 0 0 0 0 0		16 17 18 19 20 21 22 23 24 25 26 27		0 0 0 0 0 0 0 0	Water Leve	1 ****
Last Date 1 2 3 4 5 6 7 8 9 10 11 12 13	Months Reading	49,600,000 Gal. used 0 0 0 0 0 0 0 0 0 0 0 0 0		16 17 18 19 20 21 22 23 24 25 26 27		0 0 0 0 0 0 0 0	Water Leve	
Last Date 1 2 3 4 5 6 7 8 9 10 11 12 13	Months Reading	49,600,000 Gal. used 0 0 0 0 0 0 0 0 0 0 0 0 0 0 0 0 0 0		16 17 18 19 20 21 22 23 24 25 26 27		0 0 0 0 0 0 0 0	Water Leve	****
Date 1 2 3 4 5 6 7 8 9 10 11 12 13 14 15	Months Reading	49,600,000 Gal. used 0 0 0 0 0 0 0 0 0 0 0 0 0 0 0 0 0 0		16 17 18 19 20 21 22 23 24 25 26 27 28		0 0 0 0 0 0 0 0	Water Leve	
Last Date 1 2 3 4 5 6 7 8 9 10 11 12 13 14 15	Months Reading Meter Reading*	49,600,000 Gal. used 0 0 0 0 0 0 0 0 0 0 0 0 0 0 0 0 0 0	ater Level****	16 17 18 19 20 21 22 23 24 25 26 27 28		0 0 0 0 0 0 0 0 0	Water Leve	0
Last Date 1 2 3 4 5 6 7 8 9 10 11 12 13 14 15 * Read ** If tak	Months Reading Meter Reading* meter same time eachen, read at end of non	49,600,000 Gal. used 0 0 0 0 0 0 0 0 0 0 0 0 0 0 0 0 0 0	ater Level****	16 17 18 19 20 21 22 23 24 25 26 27 28	49,600,000	0 0 0 0 0 0 0 0 0 0 0 0 0 0 0 0 0 Total Gallons During Quarter	Water Leve	
Last Date 1 2 3 4 5 6 7 8 9 10 11 12 13 14 15 * Read *** If tak	Months Reading Meter Reading* meter same time each	49,600,000 Gal. used 0 0 0 0 0 0 0 0 0 0 0 0 0 0 0 0 0 0	Total Ga	16 17 18 19 20 21 22 23 24 25 26 27 28	49,600,000	0 0 0 0 0 0 0 0 0 0	Water Leve	
Last Date 1 2 3 4 5 6 7 8 9 10 11 12 13 14 15 * Read ***If tak ****If tak	Months Reading Meter Reading* meter same time each en, read at end of non ten, read at end of hea	49,600,000 Gal. used 0 0 0 0 0 0 0 0 0 0 0 0 0 0 0 0 0 0	Total Ga	16 17 18 19 20 21 22 23 24 25 26 27 28 allons Wonth	49,600,000	0 0 0 0 0 0 0 0 0 0 0 0 0 0 0 0 0 0 Total Gallons During Quarter Total Oper.	Water Leve	0
Last Date 1 2 3 4 5 6 7 8 9 10 11 12 13 14 15 * Read ***If tak ****If tak	Meter Reading* Meter Reading* meter same time each en, read at end of non ten, read at end of heaken in one well in a fie	49,600,000 Gal. used 0 0 0 0 0 0 0 0 0 0 0 0 0 0 0 0 0 0	Total Ga	16 17 18 19 20 21 22 23 24 25 26 27 28 allons Wonth verage	49,600,000	0 0 0 0 0 0 0 0 0 0 0 0 0 0 0 0 0 0 0	Water Leve	0

	orm W-2 (3-80)	2122			'H OF VIRGINIA		Year_	
SWCB	Form GW-6 (3-80)				E AND USE REPO	ORT		TH FEBRUARY
		State Department of H					Quart	er 🗇 2 3 4
Water S		Public. Send copy of re			ater Control Board Offi	ce <u>and</u>		(Circle One)
X	_ Well(s)	Regional State Health	Department O	ffice				County/ City
	Spring(s)	Industrial. Send copy o	f report to Reg	jional State	Water Control Office			City of Franklin
	Wells and Spring(s)	1	Other. Send c	opy of repo	ort to Regional State Wa	ater Control Board Of	ffice	Á
	f Waterworks				f Operator <u>Steph</u>		-	
	of Franklin			Position	/ Title /Utility Supe	erintendent	16	
	Same		Signature Date					
	P. O. Box 1			00	_			
<u>Frank</u>	<u>lin , Va. 23851 </u> Ph	ione <u>(757)562-856</u>	7 V 19 V 1					
				Operation	Permit Number (public	3620350	_	
0.000		dustrial Other (1000					
if meas	urements are for a sing	ple-meter field reading, i	ist wells includ	led in field				7
		Owner No			Owner			
	The state of the section of the sect	Owner No		FOR THE RESERVED	Owner	No. No. of the Control of the Contro		
S	WCB No	Owner No	Owner No Owner No					
Meter n	eadings are in	Gallons	(callons 100	O's of gallo	ins cubic feet etc.)			
	Jaamigo aro m	Jamonio	_(gallono, 100	o o o gano	,,,,,,,,,,,,,,,,,,,,,,,,,,,,,,,,,,,,,,,			
CWCD	No.	man Na	# C Mall					
SWCB	NO. OW	rner No.	#5 Well				4—4	* * *
Last	Months Reading	475,000	ater Level****	Date	Meter Reading*	Gal. Used	Wate	Level****
Date	Meter Reading*	Gal. used		16		0		
1		0		17		0		
2		0		18		0		
3		Ö		19		0	1	*
4		0		20		0	1-1	
5		0		21	 	25,000		
6		25,000		22		0		
7		0		23		0		
8		Ö	-	24		0	+	
9		0		25		0	+	
10		0		26		0		
20000				=1266.7		25,000	+	
11		0		27	675,000	Should be followed a compact to the a first	4-4	
12		0		28	575,000	0	44	
13		0		<u> </u>				
14		25,000					4-4	
15		0				iii		
						•		
* Read	meter same time each	day	Total (Gallons		Total Gallons		
** If tak	en, read at end of non	pumping period	During	Month	100,000	During Quarter		225,000
***If tak	en, read at end of hea	vv- pumping period	Total (Oper		Total Oper.		
****If ta	ken in one well in a fie	ld, specify which		his Month	4	Days this Quarter		9
	I - HUNTERDALE # 5	en e	10 mars 30 - 20 mars 30 mars	Average		Daily Average		
				Month	25,000.00	During Quarter		25,000.00
			-			12000		

	orm W-2 (3-80)				TH OF VIRGINIA		Year 2019	
SWCB	Form GW-6 (3-80)	GROUNI	WATER F	PUMPAG	SE AND USE REP	ORT	MONTH FEBR	
		State Department of				x ==	Quarter (1)2 3	4
Water S	Forest East to		385 CT		later Control Board Offi	ice <u>and</u>	(Circle	25-24-6-00284
	_ Well(s)	Regional State Health					County	
	Spring(s)	Industrial. Send copy of	2.50				City of Fr	anklin
	Wells and Spring(s	5)	Other. Send o	opy of repo	ort to Regional State W	ater Control Board C	mice	
Name o	of Waterworks			Name o	of Operator Steph	nen W. Watson	_	
City	of Franklin	to tool do			/ Title Utility Sup			
Owner_	Same			Signatu	re for work	Date 3 5	-17	
Address					n Served (Public) 9.0			
Frank	<u>lin , Va. 23851 </u> Pl	hone <u>(757)562-856</u>	<u>54</u>		nnections (Public) 3.		_	
Tymo of	una: Bublia V I	ndustrial Other (Canaifu)	Operation	Permit Number (public	3620350		
		gle-meter field reading,		ded in field				
1111000	aronor a one	gio motor noto rodolity,	not wono morat	aca iii iicia				
S	WCB No	Owner No	SW	/CB No	Owner	r No		
S	WCB No.	Owner No.	SW	/CB No	Owne	r No		
S	WCB No	Owner No	SW	/CB No	Owner	No		
Meter r	eadings are in	Gallons	(gallons, 100	0's of gallo	ons, cubic feet, etc.)			
	St. P. Market and St. Commission of the Commissi							
SWCB	No. Ov	vner No.	#6 Well	-				
Last	Months Reading	618,535,000	ater Level****	Date	Meter Reading*	Gal. Used	Water Level****	•
Date	Meter Reading*	Gal. used		16		447,000	17	
1	motor reducing	586,000		17		457,000		
2	****	539,000		18	1	487,000	++	
3		517,000		19		485,000	+ +	
4		540,000		20		417,000	 	
5		440,000	-	21		427,000	1 1	
6		617,000		22		487,000	1 1	
7		367,000	\Box	23		357,000	11	
8	1 1. 14. 14.14.19	511,000		24		475,000		
9		448,000		25		377,000		
10		725,000		26		461,000		
11		336,000		27		474,000		
12		523,000		28	631,905,000			
13		562,000						
14		501,000						
15		500,000						
* Read	meter same time each	n day	Total (Salions		Total Gallons		
** If tak	en, read at end of non	pumping period	During	Month	13,370,000	During Quarter	28,4	101,000
***If tak	en, read at end of hea	vy- pumping period	Total (Oper.		Total Oper.		
	ken in one well in a fie			his Month	28	Days this Quarter		59
Wel	I - PRETLOW			Average	477 500 00	Daily Average	45.	070.00
i			During	Month	477,500.00	During Quarter	481	,372.88

NSE E	om W-2 (3-80)		COMMOR	WEALT	TH OF VIRGINIA		Year _	2019
	Form GW-6 (3-80)	GROUN			E AND USE REP	ORT		H FEBRUARY
31100	, omi 011-0 (0-00)	State Department of						7234
Nater S	Source:	The second of th			/ater Control Board Offi	ice and	Qualto	(Circle One)
	_ Well(s)	Regional State Healt						County/ City
	Spring(s)	FOR INVESTIGATION AND AND AND AND AND AND AND AND AND AN	ACTION AND ELECTRONICATION CONTRACTOR AND ACTION AND ACTION AND ACTION AND ACTION AND ACTION ACTION AND ACTION ACT		Water Control Office		(City of Franklin
	Wells and Spring(s	\$ \$.	Van 3. 3.	50 gg	ort to Regional State W	ater Control Board C	977	
	_	•						
Name o	of Waterworks			Name o	of Operator <u>Steph</u>	nen W. Watson	_	
City	of Franklin		_	Position	/ Title/ Utility Sup	erintendent		
A21110000000000000000000000000000000000	Same	water		Signatu	re Dan m	Date 3-5	-19	
	P. O. Box				n Served (Public) <u>9,0</u>	and a statement of		
Frank	<u>lin , Va. 23851 </u> Pi	hone <u>(757)562-85</u>	64_		nnections (Public) 3.	230		
			anes eu n	Operation	Permit Number (public	3620350		
251110		ndustrial Other						
f meas	urements are for a sin	gle-meter field reading	, list wells includ	ded in field				
01	A/CR No	Owner No	014	ICD No	~	r No		
		Owner No Owner No		and the second	Owner Owner	Access of the Control		
				C. A. A. A. C. A. M. M. C. A.	Owner	A DOWN ONE		
Ü	140B 140.	Owner No		ICB 140	Owile:	140		
	# f	Callana	/ II 400	01				
vieter r	eadings are in	Gallons	(gallons, 100	ios of gallo	ons, cubic feet, etc.)			
SWCB	No Ox	wner No	# 7 Well	<u> </u>				
		wner No.	#7 Well					
_ast	Months Reading	929,365,00			Meter Reading*	Gal. Used	Water	Level****
∟ast Date		929,365,00 Gai. used		16	Meter Reading*	180,000	Water	Level***
_ast Date 1	Months Reading	929,365,00 Gal. used 359,000		16 17	Meter Reading*	180,000 424,000	Water	Level***
_ast Date 1	Months Reading	929,365,00 Gai. used 359,000 182,000		16 17 18	Meter Reading*	180,000 424,000 326,000	Water	Level***
ast Date 1 2 3	Months Reading	929,365,00 Gal. used 359,000 182,000 449,000		16 17 18 19	Meter Reading*	180,000 424,000 326,000 377,000	Water	Level****
Date 1 2 3 4	Months Reading	929,365,00 Gai. used 359,000 182,000 449,000 360,000		16 17 18 19 20	Meter Reading*	180,000 424,000 326,000 377,000 360,000	Water	Level***
Date 1 2 3 4 5	Months Reading	929,365,00 Gai. used 359,000 182,000 449,000 360,000 388,000		16 17 18 19 20 21	Meter Reading*	180,000 424,000 326,000 377,000 360,000 262,000	Water	Level***
Date 1 2 3 4 5 6	Months Reading	929,365,00 Gai. used 359,000 182,000 449,000 360,000 388,000 303,000		16 17 18 19 20 21	Meter Reading*	180,000 424,000 326,000 377,000 360,000 262,000 298,000	Water	Level****
Date 1 2 3 4 5 6 7	Months Reading	929,365,00 Gai. used 359,000 182,000 449,000 360,000 388,000 303,000 393,000		16 17 18 19 20 21 22 23	Meter Reading*	180,000 424,000 326,000 377,000 360,000 262,000 298,000 299,000	Water	Level***
Date 1 2 3 4 5 6 7 8	Months Reading	929,365,00 Gai. used 359,000 182,000 449,000 360,000 388,000 303,000 393,000 361,000		16 17 18 19 20 21 22 23 24	Meter Reading*	180,000 424,000 326,000 377,000 360,000 262,000 298,000 299,000 308,000	Water	Level***
Date 1 2 3 4 5 6 7 8 9	Months Reading	929,365,00 Gai. used 359,000 182,000 449,000 360,000 388,000 303,000 393,000 361,000 181,000		16 17 18 19 20 21 22 23 24 25	Meter Reading*	180,000 424,000 326,000 377,000 360,000 262,000 298,000 299,000 308,000 493,000	Water	Level****
Date 1 2 3 4 5 6 7 8 9 10	Months Reading	929,365,00 Gai. used 359,000 182,000 449,000 360,000 388,000 303,000 393,000 361,000 181,000 553,000		16 17 18 19 20 21 22 23 24 25 26	Meter Reading*	180,000 424,000 326,000 377,000 360,000 262,000 298,000 299,000 308,000 493,000 345,000	Water	Level***
-ast Date 1 2 3 4 5 6 7 8 9 10	Months Reading	929,365,000 Gai. used 359,000 182,000 449,000 360,000 388,000 303,000 393,000 361,000 181,000 553,000 338,000		16 17 18 19 20 21 22 23 24 25 26		180,000 424,000 326,000 377,000 360,000 262,000 298,000 299,000 308,000 493,000 345,000 314,000	Water	Level***
-ast Date 1 2 3 4 5 6 7 8 9 10 11	Months Reading	929,365,000 Gai. used 359,000 182,000 449,000 360,000 388,000 303,000 393,000 361,000 181,000 553,000 338,000 363,000		16 17 18 19 20 21 22 23 24 25 26	Meter Reading*	180,000 424,000 326,000 377,000 360,000 262,000 298,000 299,000 308,000 493,000 345,000 314,000	Water	Level***
Date 1 2 3 4 5 6 7 8 9 10 11 12	Months Reading	929,365,00 Gai. used 359,000 182,000 449,000 360,000 388,000 303,000 393,000 361,000 181,000 553,000 338,000 338,000 340,000		16 17 18 19 20 21 22 23 24 25 26		180,000 424,000 326,000 377,000 360,000 262,000 298,000 299,000 308,000 493,000 345,000 314,000	Water	Level***
Date 1 2 3 4 5 6 7 8 9 10 11 12 13	Months Reading	929,365,000 Gai. used 359,000 182,000 449,000 360,000 388,000 303,000 393,000 361,000 181,000 181,000 338,000 338,000 340,000 430,000		16 17 18 19 20 21 22 23 24 25 26		180,000 424,000 326,000 377,000 360,000 262,000 298,000 299,000 308,000 493,000 345,000 314,000	Water	Level***
Date 1 2 3 4 5 6 7 8 9 10 11 12	Months Reading	929,365,00 Gai. used 359,000 182,000 449,000 360,000 388,000 303,000 393,000 361,000 181,000 553,000 338,000 338,000 340,000		16 17 18 19 20 21 22 23 24 25 26		180,000 424,000 326,000 377,000 360,000 262,000 298,000 299,000 308,000 493,000 345,000 314,000	Water	Level***
Date 1 2 3 4 5 6 7 8 9 10 11 12 13 14 15	Months Reading Meter Reading*	929,365,000 Gai. used 359,000 182,000 449,000 360,000 388,000 303,000 393,000 361,000 181,000 553,000 338,000 363,000 340,000 430,000 346,000	0 ater Level****	16 17 18 19 20 21 22 23 24 25 26 27 28		180,000 424,000 326,000 377,000 360,000 262,000 298,000 299,000 308,000 493,000 345,000 314,000 330,000	Water	Level***
Date 1 2 3 4 5 6 7 8 9 10 11 12 13 14 15	Months Reading Meter Reading*	929,365,000 Gai. used 359,000 182,000 449,000 360,000 388,000 303,000 393,000 361,000 181,000 553,000 338,000 340,000 430,000 346,000	Total (16 17 18 19 20 21 22 23 24 25 26 27 28	939,027,000	180,000 424,000 326,000 377,000 360,000 262,000 298,000 299,000 308,000 493,000 345,000 314,000 330,000	Water	
Date 1 2 3 4 5 6 7 8 9 10 11 12 13 14 15	Months Reading Meter Reading*	929,365,000 Gai. used 359,000 182,000 449,000 360,000 388,000 303,000 393,000 361,000 181,000 553,000 338,000 340,000 430,000 346,000	Total (16 17 18 19 20 21 22 23 24 25 26 27 28		180,000 424,000 326,000 377,000 360,000 262,000 298,000 299,000 308,000 493,000 345,000 314,000 330,000	Water	20,443,000
Date 1 2 3 4 5 6 7 8 9 10 11 12 13 14 15	Months Reading Meter Reading* meter same time each en, read at end of non	929,365,000 Gai. used 359,000 182,000 449,000 360,000 388,000 303,000 393,000 361,000 181,000 553,000 338,000 340,000 430,000 346,000	Total C	16 17 18 19 20 21 22 23 24 25 26 27 28	939,027,000	180,000 424,000 326,000 377,000 360,000 262,000 298,000 299,000 308,000 493,000 345,000 314,000 330,000	Water	
Date 1 2 3 4 5 6 7 8 9 10 11 12 13 14 15 ** Read	Months Reading Meter Reading*	929,365,000 Gai. used 359,000 182,000 449,000 360,000 388,000 303,000 393,000 361,000 181,000 553,000 338,000 340,000 430,000 346,000	Total C	16 17 18 19 20 21 22 23 24 25 26 27 28	939,027,000	180,000 424,000 326,000 377,000 360,000 262,000 298,000 299,000 308,000 493,000 345,000 314,000 330,000	Water	
Date 1 2 3 4 5 6 7 8 9 10 11 12 13 14 15 ** Read **** If tak***** If tak****** If tak***** If tak***** If tak***** If tak***** If tak****** If tak****** If tak****** If tak****** If tak***** If tak****** If tak***** If tak****** If tak***** If tak**** If tak***** If tak***** If tak**** If tak***** If tak**** If tak***** If tak**** If tak**** If tak**** If tak*** If tak*** If tak**** If tak*** If tak**** If tak**** If tak*** If tak***	Meter Reading* Meter Reading* meter same time each en, read at end of non en, read at end of hea	929,365,000 Gai. used 359,000 182,000 449,000 360,000 388,000 303,000 393,000 361,000 181,000 553,000 338,000 340,000 430,000 346,000	Total C During	16 17 18 19 20 21 22 23 24 25 26 27 28 Gallons Month	939,027,000	180,000 424,000 326,000 377,000 360,000 262,000 298,000 299,000 308,000 493,000 345,000 314,000 330,000 Total Gallons During Quarter Total Oper.	Water	20,443,000

Year: Month: 2019 FEBRUARY

Virginia Department of Health Office of Drinking Water Monthly Disinfection Monitoring Report

PWSID: 3620350

Waterworks: City of Franklin

Monitoring Location: Pretlow Entry Point (EP006)

Required Residual: 0.3 mg/L

Date	Time	Gallons	Entry Point	Distribution	Chlorine Tank
		Hypochlorite	Residual(mg/L	Residual (mg/L)	Gals
1	8:10	5.35 gpd	0.88	0.53	200 gals
2	8:28	5.35 gpd	0.81	0.42	
3	8:07	5.35 gpd	0.83	0.45	
4	10:52	5.35 gpd	0.98	0.53	
5	8:15	5.35 gpd	1.01	0.38	
6	10:26	5.35 gpd	0.97	0.44	
7	7:53	5.35 gpd	0.86	0.54	
8	8:14	5.35 gpd	0.98	0.27	
9	4:18	5.35 gpd	0.85	0.44	
10	15:14	5.35 gpd	0.85	0.37	
11	7:58	5.35 gpd	0.94	0.43	
12	8:04	5.35 gpd	0.80	0.45	Marian Marinese Marin
13	8:26	5.35 gpd	0.95	0.56	
14	8:01	5.35 gpd	0.94	0.50	1
15	8:25	5.35 gpd	1.00	0.51	
16	7:59	5.35 gpd	0.90	0.50	
17	9:03	5.35 gpd	0.81	0.54	1
18	9:08	5.35 gpd	1.00	0.49	
19	8:12	5.35 gpd	0.92	0.43	
20	8:02	5.35 gpd	0.86	0.52	
21	8:09	5.35 gpd	1.00	0.46	90/535 gals
22	8:00	5.35 gpd	0.85	0.46	
23	8:18	5.35 gpd	0.84	0.34	
24	8:39	5.35 gpd	1.03	0.33	
25	8:01	5.35 gpd	0.92	0.35	Ţ
26	8:25	5.35 gpd	0.95	0.38	
27	8:02	5.35 gpd	1.03	0.43	1
28	8:12	5.35 gpd	0.77	0.45	495 gals
					<u> </u>
1	1			1	

Chlorine Compound Used: Sodium Hypochlorite Liquid 12.5 %

^{**} Indicate the dates the chlorine coumpound was replinished and any operational changes/issues.

Year: Month: 2019 FEBRUARY

Virginia Department of Health Office of Drinking Water Monthly Disinfection Monitoring Report

PWSID: 3620350

Waterworks: City of Franklin

Monitoring Location: Hunterdale Entry Point (EP007)

Required Residual: 0.3 mg/L

Date	Time	Gallons	Entry Point	Distribution	Chlorine Tank
		Hypochlorite	Residual(mg/L	Residual (mg/L)	Gals
1	10:37	2.85 gpd	0.84	0.53	405 gals
2	7:26	2.85 gpd	0.69	0.46	
3	8:51	2.85 gpd	0.69	0.44	
4	11:43	2.85 gpd	0.81	0.52	
5	10:32	2.85 gpd	0.79	0.50	
6	9:14	2.85 gpd	0.81	0.49	
7	9:27	2.85 gpd	0.79	0.49	
8	10:56	2.85 gpd	0.78	0.49	
9	5:55	2.85 gpd	0.57	0.43	
10	13:26	2.85 gpd	0.72	0.43	
11	11:05	2.85 gpd	0.83	0.49	
12	10:17	2.85 gpd	0.79	0.46	
13	10:23	2.85 gpd	0.79	0.48	
14	11:02	2.85 gpd	0.79	0.47	
15	10:50	2.85 gpd	0.79	0.49	
16	8:50	2.85 gpd	0.85	0.49	
17	9:54	2.85 gpd	0.81	0.46	
18	9:57	2.85 gpd	0.82	0.47	
19	9:20	2.85 gpd	0.81	0.48	
20	10:16	2.85 gpd	0.79	0.50	
21	10:01	2.85 gpd	0.82	0.51	
22	10:12	2.85 gpd	0.86	0.51	
23	9:08	2.85 gpd	0.70	0.43	
24	9:15	2.85 gpd	0.73	0.44	i
25	9:58	2.85 gpd	0.87	0.54	
26	10:24	2.85 gpd	0.87	0.54	* ***
27	9:52	2.85 gpd	0.88	0.54	1
28	10:25	2.85 gpd	0.77	0.53	325 gals
*					

Chlorine Compound Used: Sodium Hypochlorite Liquid 12.5 %

^{**} Indicate the dates the chlorine coumpound was replinished and any operational changes/issues.

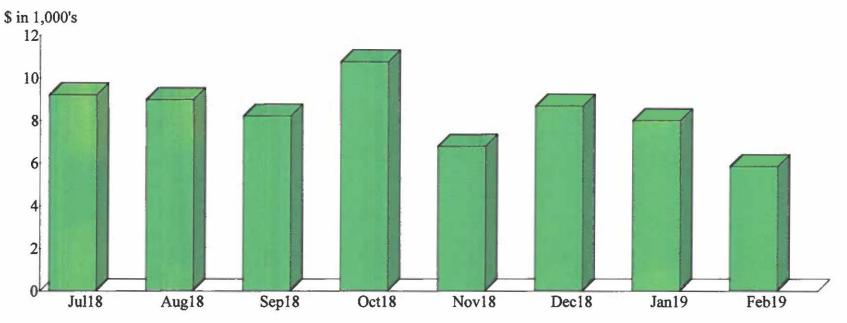
9:29 AM 03/01/19 **Accrual Basis**

Franklin Municipal Airport Sales by Item Summary February 2019

	1

					•			
	Qty	Amount	% of Sales	Avg Price	cogs	Avg COGS	Gross Margin	Gross Margin %
Inventory OSF- JetA (JetA) OSG - 100LL (100LL AvGas)	20 327.5	96.56 1,621.83	1.7% 27.8%	4.83 4.95	56.86 1,326.96	2.84 4.05	39.70 294.87	41.1% 18.2%
Total inventory	347.50	1,718.39	29.4%	4.95	1,383.82	3.98	334.57	19.5%
Parts ORF - Hangar Rental (Hangar rent)	18	4,125.00	70.6%	229.17				
Total Parts	18.00	4,125.00	70.6%	229.17				
TOTAL	365.5	5,843.39	100.0%	15.99	39	3.79		

Sales by Month July 2018 through February 2019



Sales Summary July 2018 through February 2019

ORF - Hangar Rental (Hangar rent)	51.24%
OSG - 100LL (100LL AvGas)	28.17
OSF- JetA (JetA)	20.59
Total	\$66,463.59

