### DEPARTMENTAL REPORTS

#### **APRIL 2021 MONTHLY REPORTS**

#### The following monthly reports are attached:

Building Permit Activity Report
Property Maintenance Inspection Report
Zoning Clearances Issued
Environmental Services Report
Delinquent Meals and Lodging Tax
Business License
Parks and Recreation
City Clips
Utility Outage Report
Water System Chlorination Report
Department of Environmental Quality Report
Franklin Municipal Airport

Page 1 of 2

**BUILDING PERMIT REPORT FOR THE MONTH ENDING: 04/30/2021** 

150 CONTRACTOR (1985)		AND	
	CRITTAL	CONSTRUCTI	$\alpha \mathbf{n}$

RESIDENTIAL RENOVATIONS		75
Owner/Address	Description/Parcel ID	Estimated Value
JOHNSON CLYDE & ANNIE C	RE-ROOF	70,680
608 GARDNER STREET FRANKLIN	106-(049)-8	
HACKNEY, FRANKLIN T AND OLA W	RESIDENTIAL	5,900
508 WEST SECOND AVE 23851	TP 122-(063)-BLK A-84A	
TOTAL RESIDENTIAL RENOVATIONS	2	76,580

#### COMMERCIAL CONSTRUCTION

OTHER BUILDING PERMITS

Owner/Address	Description/Parcel ID	<b>Estimated Value</b>	
H2O HOSPITALITY LLC	COMMERCIAL RENOVATIONS	19,500	
1547 ARMORY DR FRANKLIN	134-(168)-13A		
WOOD PROPERTIES	<b>COMMERCIAL RENOVATIONS</b>	133,600	
1100 ARMORY DR 23851	120-(110)-2A		
FRANKLIN ONE LLC	COMMERCIAL RENOVATIONS	20,350	
102 NORTH MAIN ST 23851	TP 107-(055)-15-7		
TOTAL COMMERCIAL RENOVATIONS:	3	173,450	
TOTAL ALL COMMERCIAL CONSTRUCTION:	3	173,450	

Owner/Address	<b>Description/Parcel ID</b>	<b>Estimated Value</b>
DREWERY, GENE H. AND COURTNEY E. 839 KIMBERLY DR 23851	GARAGE/CARPORT	17,000
TOTALS:	1	17,000
DEMOLITION PERMIT		
Owner/Address	Description/Parcel ID	Estimated Value
BLAIR LINVAL	DEMOLITION	13,795
307 WEST FIRST AVE 23851	123-(048)-BLK 32-4	
TOTALS:	1	13.795

TOTAL # OF BU	ILDING PERMITS / VALUE:	7	280,825	
CERTIFICATES	OF OCCUPANCY		300	
DATE ISSUED	ADDRESS	ТҮРЕ		
NO C/O's ISSUE	D			

Printed: 5/21/2021 11:34 am Franklin **BUILDING PERMIT REPORT FOR THE MONTH ENDING: 04/30/2021** Page 2 of 2 1,499.70 **TOTAL PERMIT & INSPECTION FEES GENERATED:** TOTAL OTHER REVENUE GENERATED: 0.00 STATE SURCHARGE COLLECTED: GENERATED: 45.30 **TOTAL REVENUE GENERATED:** 1,545.00 OTHER PERMITS ISSUED: TYPE RES COMM **VALUE FEES ELECTRICAL PERMIT** 1 2 320.00 77,200 **MECHANICAL PERMIT** 3 0 125.00 7,650 1 0 **PLUMBING PERMIT** 50.00 1,200 7 3 25 **ZONING PERMIT** 250.00 5 TOTALS: 12 745.00 86,075 PROJECT CODE RECAP **PERMITS BY TYPE # OF PERMITS EST VALUE FEES COMMERCIAL RENOVATIONS** 3 173,450 1085.00 **COMMERCIAL RENOVATIONS** 3 173,450 1085.00 1 13,795 0.00 DEMOLITION **ELECTRICAL PERMITS** 3 77.200 320.00 GARAGE/CARPORT 1 17,000 100.00 **MECHANICAL PERMIT** 3 7,650 125.00 **PLUMBING PERMITS** 1,200 50.00 **RE-ROOF** 1 145.00 70,680 1 5,900 145.00 RESIDENTIAL REPAIR-BUILDING 25 **ZONING CLEARANCE** 10 250.00 TOTALS 27 540,350 3305.00 PERMITS BY AREA DESCRIPTION **# OF PERMITS ESTIMATED VALUE** 24 366,900 FRANKLIN (ALL) TOTALS 24 366,900 INSPECTIONS BY TYPE # OF INSPECTIONS RES PERMIT TYPE COMM **BUILDING PERMIT** 23 22 1 5 1 **ELECTRICAL PERMIT** 6 5 5 0 **MECHANICAL PERMIT** 6 6 0 PLUMBING PERMIT 40 38 2 TOTALS 16 **CODE ENFORCEMENT** 

56

**TOTALS** 

<b>CODE ENFORCEMENT INSPECTIONS COMPLETED FROM: 4</b>	4/01/2021 to 4/30/2021	
---	------------------------	--

Page 1 of 2

DATE INSP	RECORD/INSP	INSP TYPE	RESULTS	INSPECTOR	OWNER PROPERTY ADDRESS
4/02/2021	X-006589-001	JV01	Α	LDC	RICH, STAN
		CHICAGO AND TIRES			104 CENTER ST
		/EHICLE AND TIRES.		100	
4/14/2021	X-006599-001	PM07	A	LDC	Verna Street
rash and Deb	ris Trash and debri	s and red truck in yard			VOITIN SCIENCE
Could not find	any red turck or de	ebris in the yard the person who c	alled it in did not k	now the numbe	r to the house.
4/14/2021	X-006613-001	LDIS	Α	cs	DUCK, BETTY
					106 SCOTT ST
	10 1000 (10 to 10 to	ipment out of alley way			
4/15/2021	X-006600-001	PM08	V	cs	
Damalitian of (	Churchina Banksia (	trash, high Grass , House is unsafe		alusua lles son ata la la	506 CHARLES STREET
20 3000 0	Commence of the commence of th			•	
4/19/2021	X-006601-001	PM06	V	CS	CARRITHERS, DONALD R 300 BANKS ST
High Grace Tal	l grass well over 1	2 inches and rotted tree.			JUV DAITAJ JI
4/19/2021	X-006602-001	PM06	V	CS	WHITEHEAD MAXINE
., 20, 2021	7 000001 001		· •	~	1617 SOUTH STREET
High Grass Hig	h grass well over 1	12 inches .			
4/19/2021	X-006605-001	PM06	V	LDC	MAXINE WHITEHEAD
*					1617 SOUTH ST
High Grass CO	MPLAINT OF OVER	-GROWTH			
4/19/2021	X-006606-001	PM06	٧	CS	DONALD CORRITHERS
					300 BANK STREET
High Grass					
4/20/2021	X-006603-001	PM06	V	CS	FISHER, GWEN
					204 WILLIS RD
High Grass Re	sidental High Grass	Complaint			
4/22/2021	X-006604-001	PM06			COUNCILL, PECOLA
4/22/2021	X-000004-001	Prioo	A	CS	1805 SOUTH ST
High Grass CO	MPLAINT SUBMIT	TED TO CITY OF FRANKLIN			1000 000 0
and the second s		ME OF INSPECTION			
4/26/2021	X-006607-001	PM07	A	CS	<u> </u>
2.40 - 12.40					236 WOODLAND
Trash and Deb	ris trash and debri	s were picked up			
4/26/2021	X-006608-001	JV01	A	cs	GALLOWAY ROSE P
					215 SOUTH COLLEGE DRIVE
NEW JUNK VE	HICLE CASE There	were no junk vehicle's or inopera	ble vehicles on the	property	
4/26/2021	X-004343-001	Z009	A	DB	Robin Wood
					249 WOODLAND DR
	rehicle was remove	70 70 70 70	<u></u>	32	
4/26/2021	X-005428-001	PM07	V	LG	Kindred , Bennie & Mary
					400 Harrison ST
The state of the s	11.000 1. 2000 100 100 100 100 100 100 100 100 10	LE STILL ON PROPERITY		A.S.	
4/29/2021	X-006610-001	PM06	y	cs	BRADSBY, LINDA
High Cases was	ade unhanithe	with reported			302 STONEWALL ST
	eds,unhealthy gro				
4/29/2021	X-006596-002	JV01	A	CS	MAY WILLIAMS ANGELA DAWN
					63 CRESCENT DR

NEW JUNK VEHICLE CASE The RV looks to be registered so therefore no violation

Franklin Date: 5/13/2021 10:59 am

CODE ENFORCEMENT INSPECTIONS COMPLETED FROM: 4/01/2021 to 4/30/2021

Page 2 of 2

DATE INSP RECORD/INSP INSP TYPE RESULTS INSPECTOR OWNER

PROPERTY ADDRESS

Remarks for X-006596-002 continued...

TOTAL # of INSPECTIONS: 16

Franklin

PERMITS ISSUED FROM: 4/01/2021 TO 4/30/2021

For Project Codes: ZC

Printed: 5/19/2021 2:04 pm

Page 1 of 1

Permit#/ Dt Issued		Property Address	Project Description	Status
DETAILS FOR PROJ	ECT CODE: ZCZ-		gh-ser	107
Z-21-000098	4/02/2021	1213 CLAY STREET FRANKLIN	ERECT FENCING; 8" WITH	3
Z-21-000099	4/02/2021	404 EAST SECOND AVENUE 23851	ZONING CLEARANCE FOR CAR	2
Z-21-000108	4/07/2021	411 SOUTH HIGH ST FRANKLIN	ZONING CLEARANCE FOR HOME	2
Z-21-000109	4/09/2021	4/09/2021 300-212 NORTH MAIN STREET 23851 ZONING CLEARANCE FOR		2
<b>Z-21-000111</b>	4/19/2021	112 HUNTERDALE ROAD 23851 ZONING CLEARANCE FOR HOME		3
Z-21-000113	4/19/2021	112 HUNTERDALE ROAD 23851	ZONING CLEARANCE FOR HOME	3
Z-21-000116	4/23/2021	109 EAST SECOND AVENUE 23851	ZONING CLEARANCE FOR	2
Z-21-000118	4/23/2021	839 KIMBERLY DR 23851	ZONING CLEARANCE FOR	2
Z-21-000122	4/29/2021	1013 CLAY ST 23851	ZONING CLEARANCE	2
2-21-000123	4/30/2021	1100-122 ARMORY FRANKLIN	ZONING CLEARANCE FOR	2
TOTALS: # of PERM	ITS: 10		0	

TOTAL # OF PERMITS: 10

Α	В	С	D	E	F	G	H	1	J
ZONING	CLEAREN	ICES REVI	EWED A	ND ISSUEI	2021 (CITY)		W. W. W. W. W.		
	_ public to table socialis troops		THE SHOWING WE ARE ALL SO		40 50 19.559 40 5 1 (Laston & SM 50)				
	Retail / Business	New SFD	New Comm	Addition s /Alts Commerc ial	Additions /Alts Residential	Home Occp.	Accessory Structures (signs, fences, pools, decks, etc.)	Tents, Promotional Displays, Other	Totals
lanuani		-	_		-				
		<u> </u>					3		
									9
presummer services	3	4	<u>_</u>						
				3	2	3		*******************	13
4									
					-				
				-			<u> </u>		
4						=			
4					-				
	2		1	A	1.4	A	-		36
	January February March April May June July August	January February March April 3 May June July August September October November December	ZONING CLEARENCES REVI  Retail / Business  January 1 February 4 April 3 May June July August September October November December	ZONING CLEARENCES REVIEWED A  Retail / Business  January 1 February March 4 1 April 3 May June July August September October November December	ZONING CLEARENCES REVIEWED AND ISSUEI  Retail / Business	ZONING CLEARENCES REVIEWED AND ISSUED 2021 (CITY)  Retail / Business  New SFD New Comm s / Alts / Alts Commerc ial  Additions / Alts Commerc ial  Residential  April 3 3 2  May  June  July  August September October November December	ZONING CLEARENCES REVIEWED AND ISSUED 2021 (CITY)  Retail / Business  New SFD New Comm s /Alts /Alts Commerc ial  January 1 6 February 1 3 1 March 4 1 3 April 3 2 3 May June July August September October November December	ZONING CLEARENCES REVIEWED AND ISSUED 2021 (CITY)  Retail / Business  Residential  Resi	ZONING CLEARENCES REVIEWED AND ISSUED 2021 (CITY)  Retail / Business  Retail / Business  Retail / Business  New SFD New Comm

# Project Status Report



# Environmental Services Division April 2021

: City of Franklin

PROJECT STATUS REPORT: City of Franklin (Environmental Services Division)  REPORTING MONTH: April 2021								
CUP/Site Plan Revieved Date	Project Title	Project Address	Owner/Applicant Name	Site Plan under Review	Bldg Permit Issued	LD Permit Issued	Total Disturbed Acreage	Design/Inspection Comments
CITY OF	FRANKLIN:							
1/6/2021	Harbor Freight	1101 Armory Drive	Holton Brinson/Jordan Trotter Commerical Real Estate	N/A	N/A			Mr. Holton Brinson submitted a conceptual site plan of a proposed Harbor Freight on a lot at 1101 Armory Drive. The Community Development Division, Ms. Walkup, Mr Copeland, and I hosted a design conference over the phon with Mr. Brinson answering preliminary questions concerning the full submission process. Community Development is awaiting full site plans, applications, and associated fees to do a full site and building plan review. I further progression in February. No further Environmenta progression in March, Ms. Smith has emailed to follow up with Mr. Brinson on any update to no answer.

i in the same		PROJECT ST	TATUS REPORT: City of F	ranklin (E	nvironme	ntal Servic	es Divisio	n)
	martine de la companya de la company		REPORTING M	ONTH: Apr	1 2021		S. FOR SEASON	
8/27/2020	Wawa - Armory Drive	1461 Armory Drive	Capital Growth Buchalter/Kimley-Horn	Completed	Under Review	Awaiting fees	2.02	Site plans received 8/27/2020. Site plan review fee paid and received. Zoning/City, Public Works, VDOT have been notified of plans. 1st submittal currently under review. 1st submittal completed and comments returned to Kimley-Horn (9/23) Awating 2nd submital. Second Submittal arrived 11/5/2020. City of Franklin staff reviewed and submitted comments back to Kimley-Horn by 11/20/2020. Kimley-Horn and the City of Franklin staff are all satisfied with comments on the site plans. The wawa project is scheduled to go before the Planning Commission on 12/17 at 5:30 pm per zoning ordinance section 24.5 item B. Wawa appeared in front of the Planning Commission on the scheduled date. The Commissioners expressed concern on the "porkchop entrace" that is proposed on the Armory Drive entrance, however, Ms. Walkup, Interim Director of Community Development, and Mr. Jeremy Yee, Professional Engineer of Kimley-Horn, ensured the Commissioners this proposal is the best design for the site. Site plans were approved by the Comissioners. Kimley-Horn submitted Third submittal of site plans on 12/18/2020 As of January 14, site plans are conditionally approved with the contingency of bonds being issued and the plat for combining two parcels has been initiated. The Community Development Division is currently awaiting for building plans and associated land disturbance permit fees. No futher progression in February. No further Environmental progression in March. Kimley-Horn continues to work with bond companies to obtain performance surety's for construction activities.
(E								
				Manager				

#### **DELINQUENT MEALS & LODGING TAX REPORT AS OF MAY 3, 2021**

#### FOR MARCH 2021

(DUE APRIL 20, 2021)

#### **MEALS TAX**

BUSINESS NAME:	MONTH DELINQUENT:	TOTAL MONTHS
CAPTAIN J	FEBRUARY & MARCH	2
CARROLS (BURGER KING)	MARCH	1
DON PANCHO'S	MARCH	1
FRANKLIN SEAFOOD	MARCH	1
OUR TREE	MARCH	1
PARK N SHOP 8	FEBRUARY & MARCH	2
PARK N SHOP 18	FEBRUARY & MARCH	2
TANDEM (MCDONALDS)	MARCH	1
TIERS TO YOU	FEBRUARY & MARCH	2
RAMOS RESTAURANT (THREE GUYS)	MARCH	1

#### (THE MAIL SEEMS TO BE AN ISSUE)

#### **LODGING TAX**

<b>BUSINESS NAME:</b>	MONTH DELINQUENT:	TOTAL MONTHS

**ALL LODGING TAX RETURNS ARE CURRENT** 

# New Business Up-date April 2021

Business Name	Location	Contact Info	Type of Service
Triad Electrical Solutions/Rebecca	15225 Carrollton Blvd.		
Jester/Contact Person	Carrollton, Virginia 23314	757-745-7111	Contractor
Unique's Home Health Care LLC/Nashon	300 North Main Street Suite 212		
Boone/Owner	Franklin, Virginia 23851	757-837-7812	Health Service
	411 South High Street		
Wiggins, Gloria	Franklin, Virginia 23851	757-274-1974	Counselling
Ghanshyam VA Inc T/a College Drive	339 North College Drive		Convience Store/New
Exxon/Dhanjay Patel/Owner	Franklin, Virginia 23851	757-268-8922	Owner
	210 South Main Street		
Ciborowski Farms/David Ciborowski/Owner	Franklin, Virginia 23851	757-675-5683	Farmers' Market
Blow's Medical Transportation LLC/Larry	112 Hunterdale Road		
Blow/Owner	Franklin, Virginia 23851	757-895-0282	Medical Transportation
Blow's In Home Health Care LLC/Larry	112 Hunterdale Road		
Blow/Owner	Franklin, Virginia 23851	757-895-0282	Health Service
Marc Jones Construction LLC/Marja	301 Morton Street		
Burney/Contact Person	Franklin, Virginia 23851	470-893-8856	Contractor
B and G Home Improvement Inc/Tammy	26821 Production Road		
Schlatter/Corporate Secretary	Virginia Beach, Virginia 23454	757-513-7008	Contractor
Graphic Threads and Design/Cheryl	102 South Main Street		
Simmons/Owner	Franklin, Virginia 23851	757-375-9644	Personal Service
Qualith Care Home Health LLC T/a	1100-122 Armory Drive		
QCHH/Valisha Warren/Owner	Franklin, Virginia 23851	757-304-1328	Health Service

	Α	В	Гс	Тр	l F	F	G	Н	<u> </u>	Ικ	1	М	T N	0	Р	Q	R	Ts	Т
1	, ,				rtment of Park	s & Recre					_				'	٧ .			<u> </u>
2				Apr-21															
3																			
4																			
5							-	Don	artment of Darks O Da	orootion								+	
-	Athletics						_	Бера	artment of Parks & Re	reation									
			ol Gam	ies (Soccer)	70		8000												
				ies (Softball )	70		- 7000 6000											+	
		_		ies (Baseball)	70		5000												
				h and Tball)	175		4000												
	PDCCC Ga			,	100		3000												
				tice (Soccer)	0		1000												
				tice (Softball )	290		0												
				tice (Baseball)	285	-		etics wan into	ities itet want	ook xing	o gers	~otal							
				ch and Tball)	360		P <sub>X</sub>	The bross "Weer."	Letinties Harket Foodbank Facial Media Fac	3 teen	Munte	and '							
	PDCCC Ga				400			ounity secie	i. sime	cover	70 6	>`							
17	PDCCC Pra	actice (Sc	oftball)		290			COLULY. St	cial Me	0									
18	Total				2,110		_		500										
19																			
20	Programs	S																	
	Girls on th				21			Farmers Market											
22	Aikido				0			4/3/2021		125									
23	Pool Club	)			4			4/10/2021		85									
24	Domino C	Club			0			4/17/2021		90									
25	Open Rec	creation			353			4/24/2021		214									
26	Pinocle				0			Total		514	•								
27	Franklin N	Ministers .	Associa	ation	0														
28	Bid Whist	t Club			0			Foodbank											
29	Dance Tea	am Practi	ice		0			Community Produce	Hub 4/6/2021	57									
	Activity of				0			Community Produce		30									
	Franklin w		coalitio	n	35			Mobile Pantry 4/10/2		246									
	Martial An Cornhole		-		120			Mount Olive Food Pa Mount Olive Food Pa		10		1							
	Total		1		529			Mount Olive Food Pa		8								+	
35			1		323			Mount Olive Food Pa		9								+	+
36	Cover 3 F	eeding						Mount Olive Food Pa	ntry 4/30/2021	11		1							
37	Breakfast	t			74			Total		380									
	Lunch				0														
	Snacks		1		74			Special Activities	14 10 00 4	_									
	Dinners				0			April Activity-To-Go 4		0									
$\vdash$	Total				148		1	April Activity-To-Go 4		1									
42		• • • •						April Activity-To-Go 4		0									
	Communi	ity Meeti	ngs		0			April Activity-To-Go 4		5									
	Total				0	<u> </u>		April Activity-To-Go 4		2									
45			<u> </u>					April Activity-To-Go 4		2									
46	Social Me	edia -Face	ebook (	Clicks	2530			April Activity-To-Go 4	1/22/2021	C									

	Α	В	С	D	Е		F	G	Н	I	K	L	М	N	0	Р	Q	R	S	Т
47	Total				2.	530			April Activity-To-Go	4/27/2021	3									
48									April Activity-To-Go	4/29/2021	0									
49	Volunte	eers							Spring Break Camp	4/5/2021 -4/9/2021	74									
50	Mobile	Pantry				20			Community Wide Ea	ster Egg Hunt 4/3/2021	125									
51	Commu	ınity Produ	ce Hub			15			Open Gym Basketba	II 4/22/2021	1									
52	Mount	Olive Food	Pantry			19			Ice Cream Social 4/6	/2021	18									
53	Girls on	the Run				12			Franklin Bowling Alle	ey Field Trip 4/7/2021	15									
54	Commu	ınity Wide I	Easter E	gg Hunt		10			Drug Awareness 4/8,		11									
55	Farmers	s Market				0			Spring Break Easter E	gg Hunt	14									
56	Franklin	n Wellness (	Coalition	)		1			Total		271									
57	April Ac	tivity-To-G	0			5														
58	Spring E	Break Camp	)			45			Athletics		2110									
59	Athletic	CS .				52			Program		529									
60	Spring E	Break Easte	r Egg Hu	int		4			Community Meeting	js	0									
61	Drug Av	wareness				10			Special Activities		271									
62	Franklin	n Bowling A	lley Field	d Trip		8			Farmers Market		514									
63	Ice Crea	am Social				8			Foodbank		380									
64	Open G	ym Basketk	oall			5			Social Media -Faceb	ook	2530									
65	Total					214			Cover 3 Feeding		148									
66									Volunteers		214									
67									<b>Grand Total</b>		6,696									



# May 2021



3	1	5	60Pers GIM		
3	1	5	60 Pan GIM		
			Mother's Day Cards	7	8
10	// Baskets & Wreaths	12	Door Knob Hanger	14	15
17	18	19	20 OPEN GIM Free Books & Frisbee	21	22
24	25	26	27	28	29
31 Memorial Day					
	24	24 25 31	24 25 26 26 31	Wreaths  17  18  19  20 OP2 O G/M Free Books & Frisbee  24  25  26  27	## Door Knob Hanger  17

# Franklin Department of Parks & Recreation

#### **Covid Restrictions:**

- 5 on 5 (10 Players)
- -30 Minute rotation (Register on site)
- -No spectators

## Open Gym Information:

- -Cost: \$5 Per Player
- -Open Gym days: Thursday's
- -Time: 6PM-8PM
- **Location: Hayden Village**

680 Oak Street

Franklin, VA 23851

# OPEN GYM SCHEDULE

08

OPEN GYM HAYDEN VILLAGE 16:00 PM

22 APR

OPEN GYM

06

OPEN GYM HAYDEN VILLAGE 16:00 PM

20

OPEN GYM
HAYDEN VILLAGE 16:00 PM

10

OPEN GYM

24

OPEN GYM
HAYDEN VILLAGE 16:00 PM

80

OPEN GYM
HAYDEN VILLAGE 16:00 PM

22

OPEN GYM
HAYDEN VILLAGE 16:00 PM

05 AUG

OPEN GYM
HAYDEN VILLAGE 16:00 PM

19 AUG

OPEN GYM
HAYDEN VILLAGE 16:00 PM

02

OPEN GYM
HAYDEN VILLAGE 16:00 PM

16

OPEN GYM

Made with PosterfulyWall.com



#### **Boys & Girls Clubs of Southeast Virginia** Franklin Unit

## 2021 Summer JAM Program



**DATES: June 14—August 20 HOURS: Monday—Friday** 7:30am-5:30pm

**Locations: S.P. Morton Elementary &** Martin L. King Jr. Community Center 683 Oak

St. Franklin, VA 23851





#### **FEE INFORMATION**

Annual Membership: \$20 Summer Registration Fee: \$25

NOTE: This is a one time fee and must be paid when the initial session fee is paid. Summer Weekly Fee: \$50 per week, per child.

> **Lunch & Snack included** FEES are NON-REFUNDABLE









#### **FNROLLMENT**

Open to all youth Ages: 6-18

Due to COVID-19 Restrictions, we will have limited availability. First come, first servel Masks will still be required! Local field trips may be scheduled according to CDC guidelines and protocols.



For more info: 757-516-1014 Club Director: **Eric Taylor** 

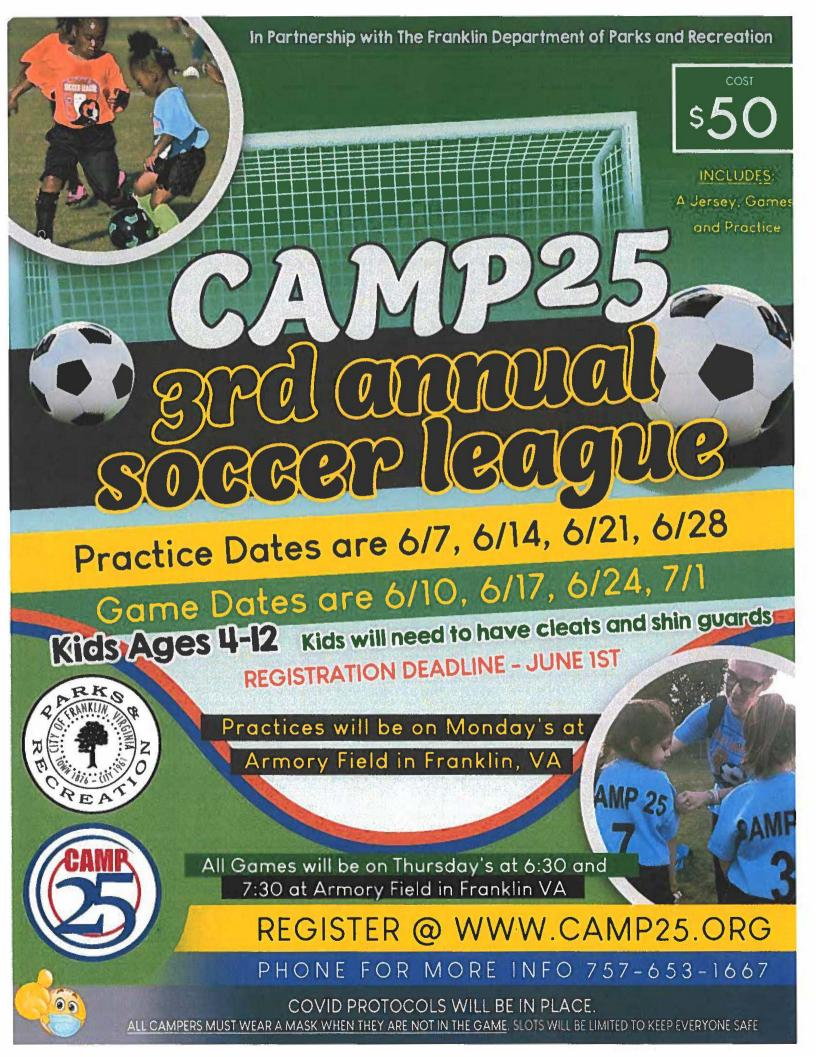
#### **PROGRAMS**

Summer Brain Gain, S.T.E.M, Arts & Crafts, Sports, Health & Life Skills, Swimming and outside activities.











#### FRANKLIN ADULT SUMMER SOCCER LEAGUE

- Registration opens April 24th and ends on May 24th at <a href="https://www.franklinfiresc.com">www.franklinfiresc.com</a>
- ❖ \$35/Player
- ❖ Ages 15 and Up
- ❖ Games on Tuesday nights beginning June 15<sup>th</sup> at Armory Field



25 INCLUDES:

INCLUDES:
CAMP, PIZZA.
AND TAKE HOME
PRIZES



Pizza Included!

CAMP

This camp will introduce campers to the profession of Nursing.

**AGES 4-17** 



Location:

Mortin Luther King Center: 683 Oak Street Franklin, VA 23851

REGISTER @ WWW.CAMP25.ORG

PHONE FOR MORE INFO 757-653-1667



COVID PROTOCOLS WILL BE IN PLACE. ALL CAMPERS MUST WEAR A MASK

Summer Youth

BASKETBALL

LEAGUE

Basketball Registration:
\$50 Per Child
www.franklinva.com-->
"Click"
Online Payment for Parks and
Recreation

Paper applications are avaliable at: 683 Oak Street Franklin, VA 23851

For further information please contact -City of Franklin Parks and Recreation at 562-2475 or league commissioner Charles Cooper at 653-6239 DATES:

June 12th-July 25th 2021 BOYS & GIRLS

LITTLE LEAGUES: AGES 4-6, 7-10 JUNIOR LEAGUES: 11-14, 15-18

> Game Dates: 10am-1pm

June 12th
June 19th
June 26th
July17th
June 24th
June 25th



Registration Starts/Ends- March 8th- July 23
Location- Hayden Village (680 Oak Street)
Game Days- Monday Nights (6PM-9PM)
Dates- August 9th- September 14th (6 weeks)
Cost - \$400 Per team (9 Players max, must have full roster when you pay)

\$50- Indiviual ( Placed on a team)

Ages- 18 & UP

You can register online at www. franklinva.com or at the community center at 683 Oak Street. Any further questions contact 562-2475.

# ADULT SOFTBALL REGISTRATION NOW OPEN

## SIGNUP ONLINE

www.franklinva.com --> Unline payments

## IN PERSON REGISTRATION

MARTIN L. KING JR. COMMUNITY CENTER 683 OAK STREET FRANKLIN, VIRGINIA 23851

TEAM COST - \$400

REGISTRATION
APRIL 1- MAY 28TH

STARTS JUNE 21ST - AUGUST 2ND (Thursday evenings)

There will be a mandatory coaches meeting May 11th 2021 at 6PM. The meeting will be held at MLK Community Center 683 Oak Street Franklin, VA 23851. Will will only be taking 6 teams max. First come, first serve. Any further questions contact 562-2475.

# MHMIHL HMID

#### OKINAWAN SHORIN RYU KARATE



Monday & Wednesday
5-6:30 pm
at City of Franklin Parks & Rec
Call Renshi Tony Leigh
Ski Warrior

Cell: (757) 653-7560 Home: (434) 658-4148



Dojo Located at:

Franklin Parks & Recreation 683 Oak Street Franklin, VA

> Kyoshi Warren Cobb Warrior Within (757) 742-1709

> > Hours:


Mon. and Tue. 5 - 6:30pm

Classes available to all Adults down to 6 years old





Class Fee \$50.00 per month Class A Day \$15.00 Drop In

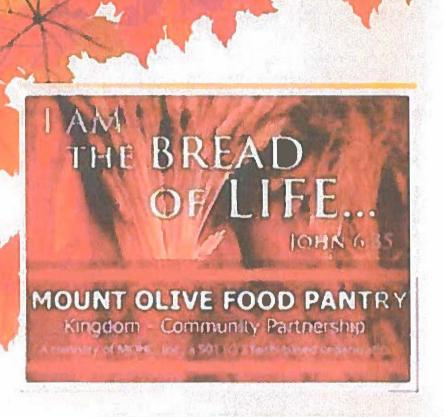


EVERY 2ND SATURDAY EACH MONTH

1:00 PM - 2:30 PM

683 OAK STREET, FRANKLIN, VA

Sponsored by The Foodbank of Southeastern
Virginia and the Eastern Shore and
Celebration Church



DISTRIBUTION FRIDAYS
12-1PM
WHILE SUPPLIES LAST

DR. MARTIN LUTHER KING, JR.
Community Center,
683 Oak Street, Franklin, VA

BISHOP SAMUEL HALL, DIRECTOR



#### 2021 Western Tidewater

#### Food Programs Schedule

Day of the Month	City	Location	Address	Program Type	Time
1st Tuesday	Yale	7 <sup>th</sup> Day Adventist Church	19155 Courthouse Rd.	Mobile Pantry	9:30a -11a
1st Friday	1st Friday Franklin National Guard Armory		900 Armory Dr.	Mobile Pantry	9:30a-11a
2nd Saturday	Franklin	Martin Luther King Community Center	683 Oak \$t	Mobile Pantry	1p - 2:30p
2nd Thursday	Smithfield	Joseph Luter Jr Sports Complex	900 W. Main Street NEW LOCATION!	Mobile Pantry	9:30a-11a
3rd Saturday	Suffolk	Greater Works	1001 Obici Industrial Blvd	Mobile Pantry	9:30a -11a
3rd Tuesday	Southampton	Southampton Meadows	33536 Phillips Street	Mobile Pantry	1p - 2:30p
4th Tuesday	Southampton	Courland Farmer's Market	24540 Agri Park Dr.	Mobile Pantry	9a - 11a
4th Tuesday	Franklin	Hayden Village	680 Oak Street	Healthy Food Pantry*	10a-4p By appointment only
1st & 2nd Tuesdays	Franklin	Martin Luther King Community Center	683 Oak St	Community Produce Hub*	10a-3p  By appointment only

<sup>\*</sup>Registration required

For more information on registering for our programs or setting an appointment, call us on our **HOTLINE** at (757) 876-1768

Schedule is subject to change. We will do our best to adhere to scheduled dates. In the event of a schedule change, we will post updates to our website at: foodbankonline.org.

The Foodbank of Southeastern Virginia and the Eastern Shore is a proud member of:











	А	В	С	D	Е	F
1			Frankli	n Power	& Light	
2			Ti	ouble Ca	lls	
3		А	pril 1, 20	21 to Ap	ril 30, 202	21
4						
5	Date:	4/10/2021				
6	Location:	117 Holy Cove	)			
7	Time first call came in:					
8	Actual Time of Outage:	730am				
9	Power restored:	8:42am				
10	Response time:					
11	Problem:	vines fuse ble	w			
12						
13	# of customers effected:	6				
14						
15	Date:	4/17/2021				
16	Location:	109 Gray Fox I	Ln			
17	Time first call came in:	11:30				
18	Actual Time of Outage:					
19	Power restored:	1:00				
20	Response time:					
21	Problem:	switch on pad	mount had	l to be rese	t	
22	# of customers effected:	8				
23						
24	Date:	4/19/2021				
25	Location:	S.High St				
26	Time first call came in:	8:14				
27	Actual Time of Outage:					
28	Power restored:	8:40				
29	Response time:					
	Problem:	Tree				
31	# of customers effected:	48				
32						
33	Date:	4/24/2021				
34	Location:	120 Holy Cove	!			
35	Time first call came in:					
36	Actual Time of Outage:	9:30				
37	Power restored:	12:15				
38	Response time:					
39	Problem:	Tree				
40	# of customers effected:	6				

Date:	Monday - 7/6/15	)				
Location:	Part of Dogwood	l Bend Road	and Sycam	ore Church	Road	
Time first call came in:	7:34pm					
Actual Time of Outage:						
Power restored:	8:15pm to 94 cu	stomers				
Power restored:	9:00pm to 2 cust	omers				
Response time:	20 minutes					
Problem:	Storm trouble -	orimary wir	e down - op	ened up "C	" phase recl	osure
# of customers effected:	96					
This opened up "C" phase	reclosure 1442 on I	Dogwood B	end Rd.			
Date:	Wednesday - 7/8	3/15				
Location:	31132 Smiths Fe	rry Road				
Time first call came in:	2:30am					
Actual Time of Outage:						
Power restored:	4:30am					
Response time:	35 minutes					
Problem:	Tree - fell across	house serv	ice and tore	it down		
# of customers effected:	2					
Wendell said it probably ro	ocked the primary p	retty good	across road			
Date:	Wednesday - 7/1	15/15				
Location:	Smiths Ferry Roa	d (Miller Fa	ırm)			
Time first call came in:	10:20am					
Actual Time of Outage:						
Power restored:	11:37am					
Response time:	15 minutes					
Problem:	Partial power - b	lown lightn	ing arrester	in the pad	mount tran	sformer
# of customers effected:	1					
Outage at Miller farm just	south of Mr. Darde	n - trouble	shooting pro	bably blink	ced him	



#### CITY OF FRANKLIN WATER SYSTEM CHLORINATION REPORT APRIL 2021

	Pretiow	Hunterdale.	Armory Dr	Public Works	Cypress Ave	Trail Road	2nd Ave
	Well # 6	Well # 7	Dist. Sys	Dist. Sys.	Dist. Sys.	Dist. Sys.	Dist. Sys.
	CI2 Res.	CI2 Res.	CI2 Res.	CI2 Res.	CI2 Res	Cl2 Res	CI2 Res.
Date	Mg/I	Mg/i	Mg/i	Mg/I	Mg/I	Mg/i	Mg/I
1	0.90	1.02	0.59	0.67	0.65	0.68	0.44
2	0.99	1.03	0.56	0.69	0.71	0.71	0.46
3	1.03	1.03	0.68	0.70	0.69	0.73	0.44
4	1.02	0.98	0.62	0.73	0.70	0.75	0.46
5	1.07	0.96	0.64	0.69	0.63	0.73	0.40
6	1.00	0.99	0.63	0.67	0.65	0.72	0.50
7	0.92	1.01	0.69	0.72	0.68	0.73	0.50
8	1.06	1.00	0.70	0.71	0.67	0.71	0.47
9	0.92	1.00	0.72	0.69	0.69	0.72	0.46
10	0.95	1.08	0.65	0.69	0.61	0.74	0.47
11	0.97	1.05	0.61	0.70	0.63	0.73	0.42
12	0.97	0.96	0.61	0.64	0.77	0.74	0.37
13	1.04	0.95	0.60	0.65	0.68	0.76	0.44
14	1.01	1.06	0.64	0.75	0.67	0.72	0.39
15	0.91	1.03	0.70	0.81	0.71	0.75	0.46
16	0.98	0.97	0.63	0.75	0.67	0.70	0.42
17	0.91	0.98	0.64	0.65	0.75	0.72	0.43
18	1.04	1.00	0.61	0.68	0.70	0.74	0.34
19	0.89	0.98	0.58	0.69	0.62	0.70	0.37
20	1.05	1.00	0.63	0.68	0.69	0.76	0.48
21	1.00	1.01	0.69	0.79	0.70	0.76	0.44
22	1.08	0.97	0.72	0.79	0.69	0.76	0.42
23	1.03	1.01	0.69	0.69	0.72	0.78	0.49
24	0.92	1.02	0.64	0.66	0.63	0.73	0.47
25	0.91	1.08	0.61	0.67	0.65	0.71	0.39
26	1.02	1.03	0.65	0.73	0.72	0.77	0.39
27	0.99	0.95	0.65	0.73	0.73	0.74	0.50
28	1.01	1.01	0.66	0.76	0.74	0.77	0.54
29	1.04	1.00	0.66	0.78	0.72	0.77	0.48
30	1.06	1.04	0.70	0.77	0.72	0.76	0.41
			11 - N. J.		Secretary 10 -		

	rm W-2 (3-80)	ODOLINE			H OF VIRGINIA	DT	Year	and Albertaine
SWCB	Form GW-6 (3-80)				E AND USE REPO	JKI		H APRIL
		State Department of I					Quart	er 1 2 3 4
Water S		Public. Send copy of re			ater Control Board Office	ce and		(Circle One)
X	_Well(s)	Regional State Health	A STATE OF THE STA					County/ City
_	Spring(s)	Industrial. Send copy o	Plus area n	Name of the state				City of Franklin
	Wells and Spring(s	5)	Other. Send	copy of repo	rt to Regional State Wa	ater Control Board Of	tice	
Name o	f Waterworks			Name of	f Operator <u>Steph</u>	en W. Watson		
City	of Franklin			Position.	Title Utility Supe	erintendent		
Owner_	Same			Signatur	e Douglan W. Water	Date 4.36	2021	
Addres:	P. O. Box 1	179		Population	Served (Public) 9,0	00	_	
Frank	in , Va. 23851 Pl	hone <u>(757)562-856</u>	34_	No. of Cor	nections (Public) <u>3.5</u>	500	_	
				Operation	Permit Number (public	) 3620350	_	
Type of	use: Public X I	ndustrial Other (	Specify)					
if meas	urements are for a sin	gle-meter field reading,	list wells incl	uded in field				
_			_					
		Owner No.	***************************************	3.70	Owner			
		Owner No			Owner			
SI	WCB No	Owner No	8	WCB No	Owner	No		
Meter re	eadings are in	Gallons	_( gallons, 10	000's of gallo	ns, cubic feet, etc.)			
SWCB	No. O	wner No.	# 4 Well					
		40.700.000				0.1111	1	-1
	Months Reading		ater Level**		Meter Reading*	Gal. Used	Wate	r Level****
Date	Meter Reading*	Gal. used		16		0	$\downarrow \downarrow$	
1		0		17		0	$\downarrow \downarrow \downarrow$	
2		0		18		0	$\bot$	
3		0		19		0		
4		0		20		0		
5		0		21		0		
6		0		22		0		
7		0		23		0		
8		0		24		0		
9		0		25		0		
10		0		26		0		- Vi
11		0		27		0		
12		0		28		0		
13		0		29		0		**
14		0		30	49,700,000	0		
15		0						
		+					لسماد	
* Read	meter same time eac	h dav	Tota	al Gallons		Total Gallons		
1	en, read at end of nor	- 2-0.0 F - 1-0.0 E		ing Month	0	During Quarter		0
100000000		A CONTRACTOR OF THE CONTRACTOR		20 1200 20 1200				
	ken, read at end of he aken in one well in a fi			al Oper. s this Month	0	Total Oper. Days this Quarter		0
	II - COLLEGE DR -#4	251 141 041		y Average		Daily Average		
vve	II - CULLEGE DK - # 4	•		y Average ing Month	0.00	During Quarter		0.00
1			-				11	









NSE E	orm W-2 (3-80)		COMMON	WEALT	H OF VIRGINIA		Year _	2021
	Form GW-6 (3-80)	GROUNI			E AND USE REPO	ORT		H APRIL
,,,,,,,,,,,,,,,,,,,,,,,,,,,,,,,,,,,,,,,	O OV 0 (0 00)	State Department of	- F		4			r 1 <b>2</b> 3 4
Nater S	Source:	section council as a section and a section of the s			ater Control Board Office	ce and		(Circle One)
	_Well(s)	Regional State Health						County/ City
	Spring(s)	Industrial. Send copy of	Augustian de l'internation de la communication de la contraction d		Water Control Office		(	City of Franklin
	Wells and Spring(s)				ort to Regional State Wa	ater Control Board O		
					od Prilitania (h. 1990). 1800 a 🚾 ez Prilitania (h. 1990). Historia (h. 1990).			
Name o	f Waterworks				f Operator <u>Steph</u>		_	
City	of Franklin				/ Title <u>Utility Supe</u>			
	Same				re Stephen W.Wo			
	P. O. Box 1				n Served (Public) 9,0			
Frank	<u>lin , Va, 23851</u> Ph	ione <u>(757)562-85</u>			nnections (Public) 3.	1.00	- 17000000	
-37 T/a	200000 140 12			Operation	Permit Number (public	) 3620350		
100000		dustrial Other	62 (0) (0)					
f meas	urements are for a sing	gle-meter field reading,	list wells include	ed in field				
۵.	AIOD N	0		OD M		NI.		
		Owner No.			Owner			
		Owner No.	The second		Owner			
91	/VCB No	Owner No.	200	CB NO	Owner	No.		
Meter n	eadings are in	Gallons	_( gallons, 1000	D's of gallo	ns, cubic feet, etc.)			
SWCB	No. Ov	ner No.	# 5 Well			5. W. W.		
	No. Ow Months Reading	<u> </u>		Date	Meter Reading*	Gal. Used	Water	Level****
Last		<u> </u>		Date 16	Meter Reading*	Gal. Used	Water	Level****
Last	Months Reading	2,725,000			Meter Reading*		Water	Level****
Last Date	Months Reading	2,725,000 Gal. used		16	Meter Reading*	0	Water	Level****
Last Date	Months Reading	2,725,000 Gal. used 0		16 17	Meter Reading*	0	Water	Level****
Last Date 1 2	Months Reading	2,725,000 Gal. used 0 0		16 17 18	Meter Reading*	0 0 0	Water	Level****
Last Date 1 2	Months Reading	2,725,000 Gal. used 0 0		16 17 18 19	Meter Reading*	0 0 0	Water	Level****
Date 1 2 3 4	Months Reading	2,725,000 Gal. used 0 0 0		16 17 18 19 20	Meter Reading*	0 0 0 0 0	Water	Level****
Last Date 1 2 3 4 5	Months Reading	2,725,000 Gal. used 0 0 0 0 0 0 0		16 17 18 19 20 21	Meter Reading*	0 0 0 0	Water	Level****
Date 1 2 3 4 5 6	Months Reading	2,725,000 Gal. used 0 0 0 0		16 17 18 19 20 21	Meter Reading*	0 0 0 0 0 0 25,000	Water	Level****
Date 1 2 3 4 5 6 7 8	Months Reading	2,725,000 Gal. used 0 0 0 0 0 0 25,000		16 17 18 19 20 21 22 23 24	Meter Reading*	0 0 0 0 0 0 0 25,000	Water	Level****
Date 1 2 3 4 5 6 7	Months Reading	2,725,000 Gal. used 0 0 0 0 0 0 25,000		16 17 18 19 20 21 22 23	Meter Reading*	0 0 0 0 0 0 25,000	Water	Level****
Date 1 2 3 4 5 6 7 8 9 10	Months Reading	2,725,000 Gal. used 0 0 0 0 0 0 25,000 0 0 0		16 17 18 19 20 21 22 23 24 25 26	Meter Reading*	0 0 0 0 0 0 25,000 0 0	Water	Level****
Date 1 2 3 4 5 6 7 8 9 10 11	Months Reading	2,725,000 Gal. used  0 0 0 0 0 0 25,000 0 0 0 0		16 17 18 19 20 21 22 23 24 25 26 27	Meter Reading*	0 0 0 0 0 0 25,000 0 0	Water	Level****
Date 1 2 3 4 5 6 7 8 9 10 11 12	Months Reading	2,725,000 Gal. used 0 0 0 0 0 0 25,000 0 0 0		16 17 18 19 20 21 22 23 24 25 26	Meter Reading*	0 0 0 0 0 0 0 25,000 0 0	Water	Level****
Date 1 2 3 4 5 6 7 8 9 10 11 12 13	Months Reading	2,725,000 Gal. used  0 0 0 0 0 0 25,000 0 0 0 0 0 0 0 0 0 0 0 0 0 0 0		16 17 18 19 20 21 22 23 24 25 26 27 28		0 0 0 0 0 0 25,000 0 0 0 25,000	Water	Level****
Date 1 2 3 4 5 6 7 8 9 10 11 12 13 14	Months Reading	2,725,000 Gal. used  0 0 0 0 0 0 25,000 0 0 0 25,000 0 0 25,000		16 17 18 19 20 21 22 23 24 25 26 27	Meter Reading*  2,825,000	0 0 0 0 0 0 25,000 0 0 0 25,000	Water	Level****
Date 1 2 3 4 5 6 7 8 9 10 11 12 13	Months Reading	2,725,000 Gal. used  0 0 0 0 0 0 25,000 0 0 0 0 0 0 0 0 0 0 0 0 0 0 0		16 17 18 19 20 21 22 23 24 25 26 27 28		0 0 0 0 0 0 25,000 0 0 0 25,000	Water	Level****
Date 1 2 3 4 5 6 7 8 9 10 11 12 13 14 15	Months Reading  Meter Reading*	2,725,000 Gal. used  0 0 0 0 0 0 0 25,000 0 0 0 0 25,000 0 0 0 0 0 0 0 0 0 0 0 0 0 0 0 0 0	ater Level****	16 17 18 19 20 21 22 23 24 25 26 27 28 29		0 0 0 0 0 0 25,000 0 0 0 0 25,000	Water	Level****
Date 1 2 3 4 5 6 7 8 9 10 11 12 13 14 15	Months Reading  Meter Reading*  meter same time each	2,725,000 Gal. used  0 0 0 0 0 0 25,000 0 0 0 25,000 0 0 0 0 0 0 0 0 0 0 0 0 0 0 0 0 0	Total C	16 17 18 19 20 21 22 23 24 25 26 27 28 29 30	2,825,000	0 0 0 0 0 0 25,000 0 0 0 0 25,000 0	Water	
Last Date 1 2 3 4 5 6 7 8 9 10 11 12 13 14 15	Months Reading  Meter Reading*  meter same time each ten, read at end of non	2,725,000 Gal. used  0 0 0 0 0 0 0 25,000 0 0 0 0 0 0 0 0 0 0 0 0 0 0 0 0 0	Total C	16 17 18 19 20 21 22 23 24 25 26 27 28 29 30		0 0 0 0 0 0 25,000 0 0 0 0 25,000 0 0	Water	Level**** 100,000
Last  Date 1 2 3 4 5 6 7 8 9 10 11 12 13 14 15 * Read ** if tal	Meter Reading*  Meter Reading*  meter same time each ten, read at end of non ten, read at end of hear	2,725,000  Gal. used  0  0  0  0  0  0  25,000  0  0  0  0  25,000  0  0  25,000  0  0  aday pumping period	Total C	16 17 18 19 20 21 22 23 24 25 26 27 28 29 30	2,825,000	0 0 0 0 0 0 25,000 0 0 0 0 25,000 0 0	Water	100,000
Last Date 1 2 3 4 5 6 7 8 9 10 11 12 13 14 15 * Read ****If tal ****If tal	Months Reading  Meter Reading*  meter same time each ten, read at end of heat tend of heat tend in one well in a field.	2,725,000  Gal. used  0  0  0  0  0  0  25,000  0  0  0  0  25,000  0  0  25,000  0  0  aday pumping period	Total C During Total C Days ti	16 17 18 19 20 21 22 23 24 25 26 27 28 29 30 Sallons Month	2,825,000	0 0 0 0 0 0 25,000 0 0 0 0 0 0 0 0 Total Gallons During Quarter Total Oper. Days this Quarter	Water	
Date 1 2 3 4 5 6 7 8 9 10 11 12 13 14 15 ** Read *** If tal **** If tal *** If tal **** If tal *** If tal **** If tal *** If ta	Meter Reading*  Meter Reading*  meter same time each ten, read at end of non ten, read at end of hear	2,725,000  Gal. used  0  0  0  0  0  0  25,000  0  0  0  0  25,000  0  0  25,000  0  0  aday pumping period	Total C During Total C Days th	16 17 18 19 20 21 22 23 24 25 26 27 28 29 30	2,825,000	0 0 0 0 0 0 25,000 0 0 0 0 25,000 0 0	Water	100,000









WSE Fo	m W-2 (3-80)				H OF VIRGINIA			2021
SWCB F	orm GW-6 (3-80)	GROUND	WATER P	PUMPAG	E AND USE REPO	ORT		TH APRIL
		State Department of I					Quart	er 1 (2)3 4
Water So		10/201	S		ater Control Board Office	ce <u>and</u>		(Circle One)
		Regional State Health	•					County/ City
11.00	- 1 1	Industrial. Send copy o		50			***	City of Franklin
	_Wells and Spring(s)	)	Other. Send o	opy of repo	ort to Regional State Wa	ater Control Board C	ffice	
	Waterworks				f Operator Steph		_	
- And Company of the	of Franklin				/ Title <u>Utility Supe</u>		. 7 . 1	61
Owner_		70			re America w.wo			<del>-</del> 0.5.
	P. O. Box 1		SZI	Α	n Served (Public) 9.0	A STATE OF THE STA	_	
Frankli	n , va. 23851 Pr	ione <u>(757)562-856</u>	04		nnections (Public) 3.5		_	
Type of	se Public Y In	ndustrial Other (	Specifu)	Operation	Permit Number (public	3020330	_	
• • • • • • • • • • • • • • • • • • • •	Williams of Constant of Consta	le-meter field reading,	5.40 #51 PR-10-11 PER PM	ded in field				
		Owner No			Owner			
		Owner No			Owner			
SV	VCB No	Owner No	SV	VCB No	Owner	No		
Meter re	adings are in	Gallons	_( gallons, 100	00's of gallo	ons, cubic feet, etc.)			
SWCB I	No. Ow	vner No.	#6 Well			10-11-11-11-11-11-11-11-11-11-11-11-11-1		
Last	Months Reading	13,203,000	ater Level****	Date	Meter Reading*	Gal. Used	Wate	r Level****
Date	Meter Reading*	Gal. used		16		416,000		
1		423,000		17		424,000		
2		400,000		18		499,000		
3		418,000		19		472,000		
4		423,000		20		356,000		
5	ā	446,000		21		440,000		
6		413,000		22		435,000		
7		524,000		23		429,000		
8		344,000		24		426,000		
9	OW:	411,000		25		459,000		
10		458,000		26		400,000		
11		462,000		27		554,000		
12		460,000		28		362,000		
13		383,000		29		419,000		
14		459,000		30	26,183,000	438,000		
15		427,000						
						_		
* Read	meter same time each	n day	Total	Gallons	\(\frac{1}{2} \)	Total Gallons		
** If take	en, read at end of non	pumping period	Durin	g Month	12,980,000	During Quarter		12,980,000
***if tak	en, read at end of hea	vv- pumping period	Total	Oper.		Total Oper.		
seals	ken in one well in a fie			this Month	30	Days this Quarter		30
****If tal		100 PC 100	270	Average		Daily Average		
1	- PRETLOW - #6		Daliy	t examination				
1	-PREILOW - #6			g Month	432,666.67	During Quarter		432,666.67

WSE F	orm W-2 (3-80)		COMMONWEALT	H OF VIRGINIA	Year 2021				
	Form GW-6 (3-80)	GROUND	WATER PUMPAG	E AND USE REPO	MONTH APRIL				
State Department of Health and State Wate				Control Board	Quarte	Quarter 1(2)3 4			
Water S	Source:	Public. Send copy of re	ater Control Board Offi	iter Control Board Office and					
Χ_	_Well(s)	Regional State Health I	Department Office				County/ City		
	Spring(s)	Industrial. Send copy of	freport to Regional State	Water Control Office		2	City of Franklin		
	Wells and Spring(s	3)	Other. Send copy of repo	rt to Regional State W	ater Control Board O	office			
Name o	f Waterworks		Name of	f Operator Steph	en W. Watson	_			
City of Franklin				Position/ Title Utility Superintendent					
	Same		Signatui	Signature Signature W. Wain Date 4-30-2021					
	P. O. Box			Served (Public) 9,0					
<u>Frank</u>	<u>lin , Va. 23851  </u> Pl	hone <u>(757)562-856</u>		nections (Public) 3.		<del></del>			
				Permit Number (public	) 3620350				
_FV8		ndustrial Other (							
if meas	urements are for a sin	gle-meter field reading, I	ist wells included in field						
	NOD N		OWOD N.						
		Owner No.		Owner					
		Owner No.	The second secon	Owner Owner					
5	WCB No	Owner No	SVVCB NO	Owner	NO				
Meter r	eadings are in	Gallons	( gallons, 1000's of gallo	ns, cubic feet, etc.)					
SWCB	No. O	wner No.	#7 Well						
Last	Months Reading	226,278,000	ater Level**** Date	Meter Reading*	Gal. Used	Water	Levei****		
Date	Meter Reading*	Gal. used	16		334,000	11	-		
1	motor reduing	332,000	17		314,000	++			
2		315,000	18		366,000	++			
3		323,000	19		332,000	+	Twi Year		
4		318,000	20		350,000	+++	7		
5		327,000	21		339,000	++	<del></del>		
6		330,000	22		322,000	╅┿			
7		362,000	23		306,000	+			
8		316,000	24		261,000	++			
9		409,000	25		297,000	+			
10		263,000	26		504,000	╁	*		
11		470,000	27		325,000	+	····		
12		361,000	28		383,000	╅			
13		342,000	29	<del> </del>	369,000	+			
14		373,000	30	236,580,000		+			
			30	230,000,000	304,000	+			
15		295,000		L,					
		•			l				
* Read meter same time each day			Total Gallons	40 000 000	Total Gallons		40 000 000		
** If taken, read at end of non pumping period			During Month	10,302,000	During Quarter	ļ.	10,302,000		
	ken, read at end of he		Total Oper.		Total Oper.		-		
****If taken in one well in a field, specify which			Days this Month	30	Days this Quarter		30		
Well - HUNTERDALE # 7			Daily Average During Month		Daily Average				
0.600.00				343,400.00	During Quarter		343,400.00		









Year: Month:

2021 APRIL

#### Virginia Department of Health Office of Drinking Water Monthly Disinfection Monitoring Report

PWSID: 3620350 Waterworks: City of Franklin

Monitoring Location: Pretlow Entry Point (EP006) Required Residual: 0.3 mg/L

Date	Time	Gallons	Entry Point	Distribution	Chlorine Tank
	1	Hypochlorite	Residual(mg/L	Residual (mg/L)	Gals
1	8:11	4.83 gpd	0.90	0.59	420 gals
2	8:16	4.83 gpd	0.99	0.56	
3	8:47	4.83 gpd	1.03	0.68	
4	8:42	4.83 gpd	1.02	0.62	
5	10:19	4.83 gpd	1.07	0.64	3 05.00
6	8:21	4.83 gpd	1.00	0.63	
7	10:12	4.83 gpd	0.92	0.69	
8	8:40	4.83 gpd	1.06	0.70	
9	8:10	4.83 gpd	0.92	0.72	1
10	9:47	4.83 gpd	0.95	0.65	
11	10:52	4.83 gpd	0.97	0.61	
12	8:02	4.83 gpd	0.97	0.61	
13	8:15	4.83 gpd	1.04	0.60	
14	8:11	4.83 gpd	1.01	0.64	
15	8:08	4.83 gpd	0.91	0.70	3-3
16	7:53	4.83 gpd	0.98	0.63	
17	9:29	4.83 gpd	0.91	0.64	
18	10:51	4.83 gpd	1.04	0.61	
19	8:12	4.83 gpd	0.89	0.58	
20	8:09	4.83 gpd	1.05	0.63	
21	8:04	4.83 gpd	1.00	0.69	
22	8:14	4.83 gpd	1.08	0.72	†
23	8:13	4.83 gpd	1.03	0.69	
24	9:45	4.83 gpd	0.92	0.64	
25	9:11	4.83 gpd	0.91	0.61	
26	8:14	4.83 gpd	1.02	0.65	
27	9:38	4.83 gpd	0.99	0.65	
28	8:15	4.83 gpd	1.01	0.66	
29	8:19	4.83 gpd	1.04	0.66	
30	8:10	4.83 gpd	1.06	0.70	275 gals
				4	

Chlorine Compound Used: Sodium Hypochlorite Liquid 12.5 %

<sup>\*\*</sup> Indicate the dates the chlorine coumpound was replinished and any operational changes/issues.



Year: Month: 2021 APRIL

# Virginia Department of Health Office of Drinking Water Monthly Disinfection Monitoring Report

PWSID: 3620350

Waterworks: City of Franklin

Monitoring Location: Hunterdale Entry Point (EP007)

Required Residual: 0.3 mg/L

Date	Time	Gallons	Entry Point	Distribution	Chlorine Tank
		Hypochlorite	Residual(mg/L	Residual (mg/L)	Gals
1	10:53	3.17 gpd	1.02	0.68	470 gals
2	11:02	3.17 gpd	1.03	0.71	
3	10:03	3.17 gpd	1.03	0.73	
4	10:19	3.17 gpd	0.98	0.75	
5	10:57	3.17 gpd	0.96	0.73	
6	11:20	3.17 gpd	0.99	0.72	
7	11:05	3.17 gpd	1.01	0.73	100 - 100 -
8	11:14	3.17 gpd	1.00	0.71	
9	10:36	3.17 gpd	1.00	0.72	
10	8:41	3.17 gpd	1.07	0.74	
11	10:15	3.17 gpd	1.05	0.73	
12	10:55	3.17 gpd	0.96	0.74	
13	11:07	3.17 gpd	0.95	0.76	
14	10:41	3.17 gpd	1.06	0.72	
15	10:55	3.17 gpd	1.03	0.75	
16	11:06	3.17 gpd	0.97	0.70	
17	10:53	3.17 gpd	0.98	0.72	
18	11:28	3.17 gpd	1.00	0.74	
19	10:45	3.17 gpd	0.98	0.70	
20	11:23	3.17 gpd	1.00	0.76	
21	10:46	3.17 gpd	1.01	0.76	
22	10:39	3.17 gpd	0.97	0.76	
23	10:46	3.17 gpd	1.01	0.78	
24	8:35	3.17 gpd	1.02	0.73	
25	8:17	3.17 gpd	1.08	0.71	
26	10:53	3.17 gpd	1.03	0.77	
27	11:06	3.17 gpd	0.98	0.74	
28	11:17	3.17 gpd	1.01	0.77	
29	11:09	3.17 gpd	1.00	0.77	
30	10:46	3.17 gpd	1.04	0.76	375 gals

Chlorine Compound Used: Sodium Hypochlorite Liquid 12.5 %

<sup>\*\*</sup> Indicate the dates the chlorine coumpound was replinished and any operational changes/issues.

Month of:	Apr-21		
_		Rain:	
1	17779386	139830	1.00
2	17899802	120416	0.10
3	18001982	102180	0.00
4	18091432	89450	0.00
5	18176026	84594	0.00
6	18268136	92110	0.00
7	18350532	82396	0.00
8	18427402	76870	0.00
9	18508866	81464	0.00
10	18606426	97560	1.20
11	18677978	71552	0.40
12	18780378	102400	0.10
13	18869838	89460	0.00
14	18948162	78324	0.00
15	19064732	116570	1.00
16	19173932	109200	0.00
17	19257674	83742	0.00
18	19331416	73742	0.00
19	19416782	85366	0.00
20	19492826	76044	0.01
21	19562474	69648	0.01
22	19632912	70438	0.10
23	19706838	73926	0.00
24	19777380	70542	0.00
25	19857242	79862	0.04
26	19933604	76362	0.00
27	20005642	72038	0.00
28	20074830	69188	0.00
29	20138180	63350	0.00

**30** 20202526 64346 0.00

**Total** 2,562,970 3.96

#### **Isle of Wight County**

#### Flow Report and Rain Fall

**Last Reading Prior Month** 17639556

# COURTLAND WASTEWATER TREATMENT PLANT EDGEHILL PUMP S

#### DATA CHART

Α	D	R	ı	ı	2	N	7	1

DATE	DAY	OPERATOR	TIME	METER READING	<b>GALLONS PUMPED</b>
	1 Thursday	TC	8:34 AM	10375560	24,350
	2 Friday	CC	12:20 PM	10399910	69,660
	3 Saturday	TC	10:50 AM	10469570	31,040
	4 Sunday	CC	11:21 AM	10500610	25,370
	5 Monday	PD	12:22 PM	10525980	18,360
	6 Turesday	TC	10:15 AM	10544340	21,180
	7 Wednesday	MB	12:13 PM	10565520	15,830
	8 Thursday	PD	10:06 AM	10581350	16,270
	9 Friday	MB	11:49 AM	10597620	23,280
	10 Saturday	PD	12:11 PM	10620900	23,550
	11 Sunday	MB	12:05 PM	10644450	24,070
	12 Monday	TC	10:09 AM	10668520	18,200
	13 Tuesday	PD	8:22 AM	10686720	18,010
	14 Wednesday	CC	9:37 AM	10704730	57,110
	15 Thursday	CC	11:20 AM	10761840	40,970
	16 Friday	TC	8:45 AM	10802810	37,210
	17 Saturday	CC	10:20 AM	10840020	15,800
	18 Sunday	TC	2:13 PM	10855820	17,540
	19 Monday	MB	1:15 PM	10873360	16,290
	20 Tuesday	CC	12:03 PM	10889650	14,500
	21 Wednesday	PD	8:30 AM	10904150	18,450
	22 Thursday	PD	8:58 AM	10922600	16,690
	23 Friday	MB	12:06 PM	10939290	14,950
	24 Saturday	PD	1:19 PM	10954240	19,330
	25 Sunday	MB	2:06 PM	10973570	16,240
	26 Monday	CC	12:45 PM	10989810	12,970
	27 Tuesday	TC	10:04 AM	11002780	13,180
	28 Wednesday	CC	11:21 AM	11015960	12,290
	29 Thursday	TC	9:48 AM	11028250	12,120
	30 Friday	CC	11:31 AM	11040370	12,950

Totals	677,760
Average	22.592