DEPARTMENTAL REPORTS

JANUARY 2021 MONTHLY REPORTS

The following monthly reports are attached:

Building Permit Activity Report
Property Maintenance Inspection Report
Zoning Clearances Issued
Environmental Services Report
Delinquent Meals and Lodging Tax
Business License
Parks and Recreation
City Clips
Utility Outage Report
Water System Chlorination Report
Department of Environmental Quality Report
Franklin Municipal Airport

Printed: 3/04/2021 11:51 am Page 1 of 2

RESIDENTIAL CONSTRUCTION

RESIDENTIAL CONSTRUCTION		
NEW SINGLE FAMILY		
Owner/Address	Description/Parcel ID	Estimated Value
RACHEL BLOW	NEW SINGLE FAMILY	99,100
206 COBB ST 23851	TP 137-(059)-124	
TOTAL NEW SINGLE FAM CONSTRUCTION:	1	99,100
RESIDENTIAL ADDITIONS		
Owner/Address	Description/Parcel ID	Estimated Value
LAWRENCE WAVERLY JR	RESIDENTIAL ADDITION	6,960
773 OAK STREET 23851	155-121-2	
TOTAL RESIDENTAL ADDITIONS:	1	6,960
RESIDENTIAL RENOVATIONS		· · · · · · · · · · · · · · · · · · ·
Owner/Address	Description/Parcel ID	Estimated Value
BROBST, MICHAEL & DIANE	RE-ROOF	43,135
309 WEST FIRST AVE 23851	123-(048)-BLK 32-5	and • state to
WYCHE, DONALD	RESIDENTIAL	4,000
502 NORFLEET ST 23851	106-(048)-BLK 9-28	
T \$ A ENTERPRISE LLC	RESIDENTIAL RENOVATIONS	10,000
310 BARRETT ST 23851	123-(072)-BLK 6-83	•
MANDY CRUMPLER	RESIDENTIAL RENOVATIONS	10,000
1417 CLAY ST 23851	087-(020)-3	
BRYANT, JOHN	RESIDENTIAL RENOVATIONS	51,500
503 CLAY ST 23851	106-48-1-3	Marie Version de
TOTAL RESIDENTIAL RENOVATIONS	5	118,635
TOTAL ALL RESIDENTAL CONSTRUCTION:	7	224,695
DEMOLITION PERMIT		
Owner/Address	Description/Parcel ID	Estimated Value
D W FRANKLIN LLC	DEMOLITION	20,000
602 CLAY ST	106-(048)-BLK 7-11	
TOTALS:	1	20,000
TOTAL # OF BUILDING PERMITS / VALUE:	8	244,695
CERTIFICATES OF OCCUPANCY		
DATE ISSUED ADDRESS	TY	9 E
1/14/2021 200 LANDVIEW LANE 23851		
TI TTI ZUZI ZUU LAINDVIEW LAINE Z3831		RMANENT

Franklin				Printed	1: 3/04/202	21 11:51 am		
BUILDING PERMIT REPOR	T FOR THE	MONTH END	NG: 01/31/2021			Page 2 of 2		
TOTAL PERMIT & INSPEC	TION FEES	GENERATED:		2,0	81.00	₹a ¥c=		
TOTAL OTHER REVENUE O		="		0.00				
STATE SURCHARGE COLL	ECTED: GEN	ERATED:			26.65			
TOTAL REVENUE GENERA	TED:			2,1	.07.65			
OTHER PERMITS ISSUED:								
TYPE	RES	СОММ		FEES	VALUE			
ELECTRICAL PERMIT	7	0		375.00	21,200	-		
MECHANICAL PERMIT	4	0		245.00	43,580			
PLUMBING PERMIT	4	0		212.50	28,000			
ZONING PERMIT	3	0		75.00	0			
TOTALS:	18	0		907.50	92,780	a .		
PROJECT CODE RECAP								
PERMITS BY TYPE	# (OF PERMITS		EST VALUE		FEES		
RESIDENTIAL ADDITION		1	· · · · · · · · · · · · · · · · · · ·	6,960		100.00		
DEMOLITION		1		20,000		25.00		
ELECTRICAL PERMITS		7		21,200		375.00		
MECHANICAL PERMIT		4		43,580		245.00		
NEW SINGLE FAMILY DWE	LLING	1		99,100		0.00		
PLUMBING PERMITS		4		28,000		212.50		
RE-ROOF		1		43,135		285.00		
RESIDENTIAL REPAIR-BU	ILDING	1		4,000		100.00		
RESIDENTIAL RENOVATIO	NS	3		71,500		365.00		
ZONING CLEARANCE		3_		0		75.00		
TOTALS		26		337,475		1782.50		
PERMITS BY AREA								
DESCRIPTION	188	#2 9-	# OF PERMI	TS	ESTIMA	TED VALUE		
RANKLIN (ALL)			26			337,475		
TOTALS			26			337,475		
INSPECTIONS BY TYPE	5							
PERMIT TYPE	TAX.		# OF INSPECTION	IS	RES	СОММ		
BUILDING PERMIT			12		12	0		
LECTRICAL PERMIT			8		8	0		
MECHANICAL PERMIT			5		5	0		
PLUMBING PERMIT			2		2	0		
TOTALS			27		27	0		
CODE ENEODCEMENT						1/1/50		

2

29

CODE ENFORCEMENT

TOTALS

Franklin

CODE ENFORCEMENT INSPECTIONS COMPLETED FROM: 1/01/2021 to 1/31/2021

Date: 3/04/2021 2:04 pm Page 1 of 1

DATE INSP
RECORD/INSP INSP TYPE
RESULTS INSPECTOR
PROPERTY ADDRESS

1/21/2021 X-006583-001 Z008
A LDC KEFFER ELIZABABETH SCOTT
312 CARRIE DRIVE

COMPLAINT COURTEST NOTIFICATION TO REQUEST REMOVAL OF INOPERATIVE MOTOR VEHICAL LOCATED AT 111 DALE CIRCLE LOCATED IN THE CITY OF FRANKLIN PER SECTION 19-66 OF THE FRANKLIN VIGINIA CITY CODE OF ORDINANCES B-26).

VERIFIED CAR REMOVED 1/21/21 PER BEVERLY WALKUP (REFER TO FILE)

1/28/2021 X-006582-001 Z008

LDC

A

HALL R JR, MICHAEL

104 BOBWHITE LN

COMPLAINT NOTIFICATION TO REQUEST REMOVAL OF ACCUMULATION OF REFUSE AND INOPERATIVE MOTOR VEHICLE(S) ON PROPERTY (T.P.#54138-3)

VERIFIED COMPLIANCE 2/82021(REFER TO FILE)

TOTAL # of INSPECTIONS: 2

Franklin

CODE ENFORCEMENT INSPECTIONS COMPLETED FROM: 1/01/2021 to 1/31/2021

Date: 3/04/2021 2:21 pm Page 1 of 1

DATE INSP
RECORD/INSP INSPTYPE
RESULTS INSPECTOR
PROPERTY ADDRESS

1/21/2021 X-006583-001 Z008
A LDC KEFFER ELIZABABETH SCOTT
312 CARRIE DRIVE

COMPLAINT COURTEST NOTIFICATION TO REQUEST REMOVAL OF INOPERATIVE MOTOR VEHICAL LOCATED AT 111 DALE CIRCLE LOCATED IN THE CITY OF FRANKLIN PER SECTION 19-66 OF THE FRANKLIN VIGINIA CITY CODE OF ORDINANCES B-26).

VERIFIED CAR REMOVED 1/21/21 PER BEVERLY WALKUP (REFER TO FILE)

1/28/2021 X-006582-001 Z008 A LDC HALL R JR, MICHAEL 104 BOBWHITE LN

COMPLAINT NOTIFICATION TO REQUEST REMOVAL OF ACCUMULATION OF REFUSE AND INOPERATIVE MOTOR VEHICLE(S) ON PROPERTY (T.P.#54138-3)

VERIFIED COMPLIANCE 2/82021(REFER TO FILE)

TOTAL # of INSPECTIONS: 2

	Α	В	c	D	E	F	G	Н	1	J
1	ZONING	CLEAREN	ICES REVI	EWED A	ND ISSUE	D 2020 (CITY)				
2			,,,,,,,,,,,,,,,,,,,,,,,,,,,,,,,,,,,,,,				2			
3		Retail / Business	New SFD	New Comm	Addition s /Alts Commerc ial	Additions /Alts Residential	Home Occp.	Accessor y Structure s (signs, fences, pools, decks, etc.)	Tents, Promotio nal Displays, Other	Totals
4	January		1			6				
5	February		100					1		
6	March									
7	April									
8	May									
9	June									
10	July									
11	August	2								
12	September									
13	October									
14	November									
15	December									
16	Totals		1			6				7

Project Status Report



Environmental Services Division January 2021

: City of Franklin

PROJECT STATUS REPORT: City of Franklin (Environmental Services Division) REPORTING MONTH: January 2021												
CUP/Site Plan Revieved Date	Project Title	Project Address	Owner/Applicant Name	Site Plan under Review	Bldg Permit Issued	LD Permit Issued	Total Disturbed Acreage	Design/Inspection Comments				
CITY OF	FRANKLIN:											
1/6/2021	Harbor Freight	1101 Armory Drive	Holton Brinson/Jordan Trotter	N/A	N/A			Mr. Holton Brinson submitted a conceptual site plan of a proposed Harbor Freight on a lot at 1101 Armory Drive, The Community Development Division, Ms. Walkup, M Copeland, and I hosted a design conference over the phowith Mr. Brinson answering preliminary questions concerning the full submission process. Community Development is awaiting full site plans, applications, and associated fees to do a full site and building plan review.				

	PROJECT STATUS REPORT: City of Franklin (Environmental Services Division)											
REPORTING MONTH: January 2021												
9/16/2020				Reviewed,			Site Plans received 9/16/2020. Site plans currently under initial review. We have received copies of site plans, site plan review fee (\$244.50), E&S bond estimate, application for Site Development Plan Review. First submittal was completed and comments were compiled and returned to B&B Consultants for review (10/7). Awaiting Second Submittal. On 10/14, held a design meeting with architect from B&B Consultants t discuss interior design specifications. On 10/19, held on-site meeting to discuss drainage components neing redrawn and recalculated. Second submittal is due to arrive the week of November 16th. In accordance with the Zoning Ordinance section 24.5 Item B, the site plans needed approval from the Planning Commission. Planning Commission was held on 11/19; site plans were approved. Second Submittal of site plans received by the Environmental Services on 12/1/20. Site Plan second submittal comments were due to the Environmental Services division by 12/18/2020. Second Submittal Comments were sent back to B&B on 12/21; at this time, there are no other site plan comments. The comment letter consisted of requested revisions of the SWPPP and bond estimates. Awaiting third submittal. On January 8, B&B Consultants responded to the comment letter with an updated SWPPP document, registration statement and bond estimates. On January 15, the registration statement was used to file for the construction general permit through DEQ; site plans are conditionally approved. On January 22, DEQ issued the coverage letter. Community Development is still waiting to receive fees and					
Franklin CDR+J	1211 Armory Drive	Franklin Auto, LLC	Completed	not issued	Awaiting fees	3.78	copies of issuance of surety bonds for the project to begin.					

	PROJECT STATUS REPORT: City of Franklin (Environmental Services Division)											
Alberta San	the gradient de la company		REPORTING MO	NTH: Janua	ry 2021			er er er en en en en er				
8/27/2020	Wawa - Armory Drive	1461 Armory Drive	Capital Growth Buchalter/Kimley-Horn	Completed			2.02	Site plans received 8/27/2020. Site plan review fee paid and received. Zoning/City, Public Works, VDOT have been notified of plans. Ist submittal currently under review. Ist submittal completed and comments returned to Kimley-Horn (9/23) Awating 2nd submittal. Second Submittal arrived 11/5/2020. City of Franklin staff reviewed and submitted comments back to Kimley-Horn by 11/20/2020. Kimley-Horn and the City of Franklin staff are all satisfied with comments on the site plans. The wawa project is scheduled to go before the Planning Commission on 12/17 at 5:30 pm per zoning ordinance section 24.5 item B. Wawa appeared in front of the Planning Commission on the scheduled date. The Commissioners expressed concern on the "porkchop entrace" that is proposed on the Armory Drive entrance, however, Ms. Walkup, Interim Director of Community Development, and Mr. Jeremy Yee, Professional Engineer of Kimley-Horn, ensured the Commissioners this proposal is the best design for the site. Site plans were approved by the Comissioners. Kimley-Horn submitted Third submittal of site plans on 12/18/2020. As of January 14, site plans are conditionally approved with the contingency of bonds being issued and the plat for combining two parcels has been initiated. The Community Development Division is currently awaiting for building plans and associated land disturbance permit fees.				

DELINQUENT MEALS & LODGING TAX REPORT AS OF MARCH 2, 2021

FOR JANUARY 2021

(DUE FEBRUARY 20, 2021)

MEALS TAX

BUSINESS NAME:	MONTH DELINQUENT:	TOTAL MONTHS
CAPTAIN J	JAN 2021	1
CORNER OF SOUTH	NOV 2020 & JAN 2021	2
FRANKLIN STEAK & SEAFOOD	DEC 2020 & JAN 2021	2
GREAT WALL	JAN 2021	1
OUR TREE COMPANY	OCT-DEC 2020 & JAN	4
	2021	

(THE MAIL SEEMS TO BE AN ISSUE)

LODGING TAX

BUSINESS NAME:	MONTH DELINQUENT:	TOTAL MONTHS

ALL LODGING TAX RETURNS ARE CURRENT

New Business Up-date January 2021

Business Name	Location	Contact Info	Type of Service
	601 North Mechanic Street		
Zeno Wellness Group LLC/PerCilla	Suite 224		
Zeno/Owner	Franklin, Virginia 23851	757-567-5854	Mental Health
Armory Self Storage LLC/Christy	1440 Armory Drive		
Nicholson/Owner	Franklin, Virginia 23851	757-776-0071	Storage Units
Comfort Systems of Virginia Inc/Lisa	1211 Armory Drive		
Henderson/Controller	Franklin, Virginia 23851	757-558-6007	Contractor
C & A Building and Remodeling LLC/Carlos	P O Box 1355		
Lewis/Owner	Hampton, Virginia 23661	757-303-8214	Contractor
Wrights Mobile Detailing and Polishing	113 Rawlsdale Road		
LLC/William Wright/Owner	Franklin, Virginia 23851	434-774-5433	Detailing Service

	Α	В	С	D	Е	F	G	Н		K	l L	М	N
1				Franklin Departi		s & Recre							
2				Jan-21									
3													
4													
5								Don	artment of Parks & Re	croation			
	Athletics				0			рер	altillelit Ol Paiks & Ne	Creation			
7	Total				0		5000 – 4500 –						
8							4000 -						
	Programs	<u> </u>					3500 – 3000 –						
	Girls on t				0		2500 — 2000 —						
	Aikido				0		1500 -						
	Pool Club				35		1000 – 500 –						
	Domino C				0		0 -						
	Open Rec				258			etics wall rings	ities we't want	100× 400	b oets	zožal	
	Pinocle				0		PER	blog "Weer,	Actin, rems, toogh tag	zv zfeer	Olynte	rand,	
16	Franklin N	/linisters	Associa	tion	0			ounity secif	salme.	cover	7, 6) `	
	Bid Whist				0			COLUIT. SP	Activities Rocket Foodbank Facilities Laci				
	Dance Te		ce		0				So				
19	Activity o	f the wee	k		0								
	Franklin v			1	45								
21	Martial A	rts			50			Farmers Market					
22	Cornhole				0			1/9/2021		50)		
23	Total				388			1/16/2021		35	5		
24								1/23/2021		75			
25	Cover 3 F	eeding						1/30/2021		65	5		
26	Breakfast				0			Total		225			
27	Lunch				0								
28	Snacks				0			Foodbank					
	Dinners				0		1	1/8/2021		11			
	Total				0				of Southeastern Va and East	533	3		
31								1/15/2021		8	3		
	Commun							1/22/2021		9			
	Changing	the Narra	ative		20			1/29/2021		10			
	NAACP				5		1	Total		571	•		
35	Total				25	<u> </u>		Special Activities					
	Social Me	edia -Face	book r	licks	3000			Dr. King Sidewalk Art	Show	21			
	Total				3000			Build a Birdhouse Eve		15			
39								Activity-To-Go 1/5/2		10			
_	Voluntee	rs						Activity-To-Go 1/12/		8			
41	Foodbank	of South	easterr	Va and Eastern S	25		`	Activity-To-Go 1/19/		6	6		
	Activity-T				3			Activity-To-Go 1/26/		5	5		
	Build a Bi		vent		12			Activity-To-Go 1/7/2		5	5		
44	Dr. King S	idewalk A	Art Shov	v	3			Activity-To-Go 1/14/		5	5		
45	Food Ban	k			23			Activity-To-Go 1/21/	21	3	3		
46	Total				66			Activity-To-Go 1/28/	21	6	5		

	Α	В	С	D	Е	F	G	Н	I	K	L	М	N
47								Total		84			
48													
49								Athletics		0			
50								Program		388			
51								Community Meeting	gs	25			
52								Special Activities		84			
53								Farmers Market		225			
54								Foodbank		571			
55								Social Media -Faceb	ook	3000			
56								Cover 3 Feeding		0			
57								Volunteers		66			
58								Grand Total		4,359			

Franklin Department of Parks & Recreation

Looking for a summer job? The Franklin Department of Parks & Recreation is now accepting applications. Come join our team!

numer Jam's inployees

-Recreational Leaders

Applications are avaliable at City hall 207 W. Second Ave Franklin, VA 23851 or application can be obatained at www. franklinva.com--> Employment. For further information call 757-562-8508





Looking for a great summer job? The Franklin Department of Parks & Recreation are currently accepting applications.

POSITIONS AVAILABLE:

- Pool Manager
 - Lifeguards
- Gate Attendants



Applications are available at City hall 207 W. Second Ave Franklin, VA 23851 or application can be obtained at www. franklinva.com --> Employment. For Further information call 757-562-8508



Franklin Girls GOTR Team

Practice starts March 8th!

Mondays & Wednesdays 4:30 PM - 6:00 PM

For more information contact:

Program Director Ali Reynolds ali@gotrhr.org / 804-928-4554 Franklin Parks & Recreation 757-562-2475

Space is limited to 15 girls!

Register opens February 15th www.gotrhr.org

Not Cancelled: Building Confident Girls To ensure the safety of girls and our trained volunteer coaches, our trusted curriculum has been modified to include physical distancing precautions and the ability to seamlessly transition to virtual programming should the need arise.

Included with the \$10 registration fee:



- . Cinch Sack
- **&** GOTR Water Bottle
- GOTR T-Shirt
- 🛊 5k Finisher Medal
- * 5k Souvenir Bib
- * 8 Weeks of Lessons
- Colored Pencils & Sharpener
- Activity Journal
- Cloth Face Covering
- Hand Sanitizer
- * Disinfecting Wipes
- Tissues

Thanks to the Obici Healthcare
Foundation, we are able to offer a
reduced registration fee. All participants
will receive a FREE pair of running
shoes in their size!



MARTIAL ARTS

OKINAWAN SHORIN RYU KARATE

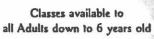


Monday & Wednesday
5-6:30 pm
at City of Franklin Parks & Rec
Call Renshi Tony Leigh
Ski Warrior
Cell: (757) 653-7560
Home: (434) 658-4148



Dojo Located at: Franklin Parks & Recreation 683 Oak Street Franklin, VA

Kyoshi Warren Cobb Warrior Within (757) 742-1709 Hours: Mon. and Tue. 5 - 6:30pm







Class Fee \$50.00 per month Class A Day \$15.00 Drop In



Registration Starts/Ends- April 1ST- May 10TH

Location- Hayden Village (680 Oak Street)

Game Days- Monday Nights (6PM-9PM)

Dates- June 7th- July 5th (5 weeks)

Cost - \$400 Per team (9 Players max, must have

full roster when you pay)

\$50- Indiviual (Placed on a team)

Ages- 18 & UP

You can register online at www. franklinva.com or at the community center at 683 Oak Street. Any further questions contact 562-2475.

Franklin Department of Parks & Recreation

Covid Restrictions:

- 5 on 5 (10 Players)
- -30 Minute rotation (Register on site)
- -No spectators

Open Cym Information:

- -Cost: \$5 Per Player
- -Open Gym days: Thursday's
- -Time: 6PM-8PM
- -Location: Hayden Village

680 Oak Street

Franklin, VA 23851

OPEN GYM SCHEDULE

08

OPEN GYM HAYDEN VILLAGE 16:00 PM

22

OPEN GYM HAYDEN VILLAGE 16:00 PM

06

OPEN GYM HAYDEN VILLAGE 16:00 PM

20

OPEN GYM HAYDEN VILLAGE 16:00 PM

10

OPEN GYM HAYDEN VILLAGE 16:00 PM

24

OPEN GYM
HAYDEN VILLAGE 16:00 PM

08

OPEN GYM HAYDEN VILLAGE 16:00 PM

22

OPEN GYM HAYDEN VIELAGE 16:00 PM

Q5 AUG

OPEN GYM HAYDEN VILLAGE 16:00 PM

19 AUG

OPEN GYM HAYDEN VILLAGE 16:00 PM

02

OPEN GYM HAYDEN VILLAGE 16:00 PM

16 SEP

OPEN GYM HAYDEN VELAGE 16:00 PM



2021 Western Tidewater

Food Programs Schedule

	Day of the Month	City	Location	Address	Program Type	Time
	1st Tuesday	Yale	7 th Day Adventist Church	19155 Courthouse Rd.	Mobile Pantry	9:30a -11a
	1st Friday	Franklin	National Guard Armory	900 Armory Dr.	Mobile Pantry	9:30a-11a
	2nd Saturday	Franklin	Martin Luther King Community Center	683 Oak St	Mobile Pantry	1p - 2:30p
	2nd Thursday	Smithfield	Joseph Luter Jr Sports Complex	900 W. Main Street NEW LOCATION!	Mobile Pantry	9:30a-11a
	3rd Saturday	Suffolk	Greater Works	1001 Obici Industrial BIVd	Mobile Pantry	9:30a -11a
	3rd Tuesday	Southampton	Southampton Meadows	33536 Phillips Street	Mobile Pantry	1p - 2:30p
	4th Tuesday	Southampton	Courtland Farmer's Market	24540 Agri Park Dr.	Mobile Pantry	9a-11a
e	4th Tuesday	Franklin	Hayden Village	680 Oak Street	Healthy Food Pantry*	10a-4p By appointment only
<	1st & 2nd Tuesdays	Franklin	Martin Luther King Community Center	683 Oak St	Community Produce Hub*	10a-3p By appointment only

*Registration required

For more information on registering for our programs or setting an appointment, call us on our HOTLINE at (757) 876-1768

Schedule is subject to change. We will do our best to adhere to scheduled dates. In the event of a schedule change, we will post updates to our website at: foodbankonline.org.

The Foodbank of Southeastern Virginia and the Eastern Shore is a proud member of:











FRANKLIN PARKS & RECREATION PRESENTS...

2021 SUMMER YOUTH ATHLETIC LEAGUE

LOCATION: Armory Park Complex (920 Armory Drive)

GAME DAYS: SATURDAY (10AM-2PM)

DATE: MAY 5TH- JUNE 2ND (5 WEEKS)

COST: \$50

AGES: 4-6

T-BALL



LOCATION: Armory Park Complex (920 Armory Drive)

GAME DAYS: WEDNESDAY (6PM-8PM)

DATE: JUNE 16TH - JULY 14TH [5 WEEKS]

COST: \$50

AGES: 4-14

SOCCER



LOCATION: Hayden Village (680 Dak Street)

GAME DAYS: SUNDAY (10AM-1PM)

DATE: AUGUST 7TH - SEPTEMBER 11TH (5 WEEKS)

COST: \$50

AGES: 4-17

BASKETBALL



For More Information Call: 757-562-2475
You can register online or paper application.
www.franklinva.com





	А	В	С	D	E	F
1			Franklin	Power & Light		
2			Tro	uble Calls	}	
3		Ja	nuary 1, 2020) to Janua	ary 31, 20	20
4						
5	Date:	1/30/2021				
6	Location:	605 Norfleet s	t			
7	Time first call came in:					
8	Actual Time of Outage:	10:59				
9	Power restored:	11:52				
10	Response time:					
11	Problem:	fuse pulled into		Caleb on call		
12	# of customers effected:					
13	# of customers effected:	1				

	G
1	
2	
3	
4	
4 5 6	
6	
7	
8	
9	
10	
11	
12 13	
13	

Date:	Monday - 7/6/15)				
Location:	Part of Dogwood					
Time first call came in:	7:34pm					
Actual Time of Outage:						
Power restored:	8:15pm to 94 cu	stomers				
Power restored:	9:00pm to 2 cust	omers				
Response time:	20 minutes					
Problem:	Storm trouble -	orimary wir	e down - op	ened up "C	" phase recl	osure
# of customers effected:	96					
This opened up "C" phase	reclosure 1442 on I	Dogwood B	end Rd.			
Date:	Wednesday - 7/8	3/15				
Location:	31132 Smiths Fe	rry Road				
Time first call came in:	2:30am					
Actual Time of Outage:						
Power restored:	4:30am					
Response time:	35 minutes					
Problem:	Tree - fell across	house serv	ice and tore	it down		
# of customers effected:	2					
Wendell said it probably ro	ocked the primary p	retty good	across road			
Date:	Wednesday - 7/1	15/15				
Location:	Smiths Ferry Roa	d (Miller Fa	ırm)			
Time first call came in:	10:20am					
Actual Time of Outage:						
Power restored:	11:37am					
Response time:	15 minutes					
Problem:	Partial power - b	lown lightn	ing arrester	in the pad	mount tran	sformer
# of customers effected:	1					
Outage at Miller farm just	south of Mr. Darde	n - trouble	shooting pro	bably blink	ced him	



CITY OF FRANKLIN WATER SYSTEM CHLORINATION REPORT

JANUARY 2021

	Pretiow	Hunterdale.	Armory Dr	Public Works	Cypress Ave	Trail Road	2nd Ave
	Well # 6	Well #7	Dist. Sys	Dist. Sys.	Dist. Sys.	Dist. Sys.	Dist. Sys.
	CI2 Res.	CI2 Res.	Cl2 Res.	CI2 Res.	Cl2 Res	CI2 Res	CI2 Res.
Date	Mg/I	Mg/I	Mg/I	Mg/l	Mg/l	Mg/I	Mg/I
1	1.03	0.10	0.61	0.61	0.56	0.67	0.42
2	1.05	0.99	0.66	0.69	0.63	0.69	0.44
3	1.04	0.91	0.59	0.54	0.65	0.66	0.49
4	1.07	0.94	0.61	0.69	0.66	0.70	0.44
5	1.01	1.01	0.63	0.69	0.63	0.66	0.42
6	0.99	1.03	0.68	0.69	0.80	0.69	0.42
7	1.10	1.01	0.62	0.64	0.69	0.66	0.46
8	1.01	0.98	0.68	0.70	0.69	0.69	0.48
9	1.04	0.97	0.69	0.71	0.66	0.69	0.48
10	1.06	1.01	0.62	0.68	0.70	0.70	0.47
11	0.98	0.98	0.63	0.65	0.67	0.70	0.46
12	0.95	0.97	0.63	0.71	0.68	0.69	0.48
13	0.93	0.99	0.68	0.71	0.65	0.69	0.49
14	1.02	1.03	0.65	0.68	0.66	0.69	0.48
15	0.93	0.96	0.64	0.72	0.68	0.70	0.50
16	0.95	0.97	0.62	0.63	0.60	0.67	0.38
17	0.98	0.99	0.65	0.61	0.65	0.67	0.47
18	1.04	0.93	0.64	0.64	0.67	0.67	0.44
19	0.95	0.99	0.62	0.64	0.68	0.73	0.50
20	1.03	1.07	0.61	0.70	0.67	0.73	0.50
21	0.96	1.01	0.61	0.69	0.68	0.71	0.50
22	0.94	1.00	0.61	0.68	0.69	0.73	0.53
23	1.06	0.98	0.69	0.67	0.67	0.72	0.48
24	0.94	0.97	0.63	0.70	0.68	0.71	0.45
25	1.09	0.98	0.62	0.67	0.67	0.70	0.48
26	1.10	1.00	0.63	0.66	0.65	0.70	0.50
27	1.03	0.97	0.69	0.75	0.65	0.68	0.54
28	1.06	0.97	0.68	0.71	0.65	0.69	0.52
29	1.10	0.93	0.71	0.69	0.66	0.69	0.55
30	1.03	0.93	0.72	0.64	0.63	0.70	0.47
31	1.05	0.95	0.73	0.71	0.67	0.63	0.58

COMMONWEALTH OF VIRGINIA Year 2021 WSE Form W-2 (3-80) **GROUND WATER PUMPAGE AND USE REPORT** SWCB Form GW-6 (3-80) MONTH JANUARY State Department of Health and State Water Control Board Quarter (1) 2 3 4 Public. Send copy of report to Regional State Water Control Board Office and Water Source: (Circle One) X Well(s) Regional State Health Department Office County/ City __Spring(s) Industrial. Send copy of report to Regional State Water Control Office City of Franklin Wells and Spring(s) Other. Send copy of report to Regional State Water Control Board Office Name of Operator Stephen W. Watson Name of Waterworks Position/ Title Utility Superintendent City of Franklin Signature) Tephan N. war Date 2-1-2021 Owner_Same Addres: P. O. Box 179 Population Served (Public) 9,000 Franklin , Va. 23851 Phone (757)562-8564 No. of Connections (Public) 3,500 Operation Permit Number (public) 3620350 Type of use: Public X Industrial Other (Specify) If measurements are for a single-meter field reading, list wells included in field SWCB No. _____ Owner No. ____ SWCB No. _____ Owner No. _____
 SWCB No.
 Owner No.
 SWCB No.
 Owner No.

 SWCB No.
 Owner No.
 Owner No.
 SWCB No. _____ Owner No. ____ Meter readings are in ______ (gallons, 1000's of gallons, cubic feet, etc.) SWCB No. Owner No. # 4 Well 49,700,000 ater Level**** Last Months Reading Date Meter Reading* Gal. Used Water Level**** Gal. used 16 0 Meter Reading* Date 1 0 17 0 2 ō 18 0 3 ō 19 0 20 4 0 0 21 5 0 0 22 ō 6 Ō Ō 23 0 Ō 24 0 8 9 0 25 0 10 $\overline{\mathbf{o}}$ 26 0 11 27 0 0 12 Ō 28 0 13 0 29 0 14 30 0 0 49,700,000 0 15 O 31

•	Read	meter	same	time	each	day
		0000000 NORTH NORTH NO. 12		20.550	•	

** If taken, read at end of non pumping period

If taken, read at end of heavy- pumping period *If taken in one well in a field, specify which

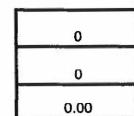
Well - COLLEGE DR

Total Gallons During Month

Total Oper. Days this Month Daily Average

During Month

0	Total Gallons During Quarter
0	Total Oper. Days this Quarter
0.00	Daily Average During Quarter









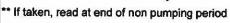
SWCB Form GW-6 (3-80) State Department of Health and State Water Control Board Qui Water Source:	ar _2021 NTH JANUARY Parter 2 3 4 (Circle One) County/ City City of Franklin
State Department of Health and State Water Control Board Water Source: Public. Send copy of report to Regional State Water Control Board Office and X Well(s) Regional State Health Department Office Spring(s) Industrial. Send copy of report to Regional State Water Control Office Wells and Spring(s) Other. Send copy of report to Regional State Water Control Board Office Name of Waterworks City of Franklin Owner Same Addres: P. O. Box 179 Population Served (Public) 9,000 Operation Permit Number (public) 3500 Operation Permit Number (public) 3620350 Type of use: Public X Industrial Other (Specify) If measurements are for a single-meter field reading, list wells included in field SWCB No. Owner No. Owner No. SWCB No. Owner No. Owner No. Owner No. Owner No. Owner N	(Circle One) County/ City City of Franklin
Water Source: Public. Send copy of report to Regional State Water Control Board Office and X Well(s) Regional State Health Department Office Industrial. Send copy of report to Regional State Water Control Office Wells and Spring(s) Other. Send copy of report to Regional State Water Control Board Office Wells and Spring(s) Other. Send copy of report to Regional State Water Control Board Office Wells and Spring(s) Other. Send copy of report to Regional State Water Control Board Office Wells and Spring(s) Other. Send copy of report to Regional State Water Control Office Wells and Spring(s) Other. Send copy of report to Regional State Water Control Office Industrial State Water Control Office Wells Water Control Office Industrial State Water Contro	(Circle One) County/ City City of Franklin
X Well(s) Regional State Health Department Office Spring(s) Industrial. Send copy of report to Regional State Water Control Office Wells and Spring(s) Other. Send copy of report to Regional State Water Control Board Office Wells and Spring(s) Other. Send copy of report to Regional State Water Control Board Office Wells and Spring(s) Other. Send copy of report to Regional State Water Control Board Office Wells and Spring(s) Other. Send copy of report to Regional State Water Control Board Office Wells and Spring(s) Other Send copy of report to Regional State Water Control Board Office Wells of Regional State Water Control Office Wellson Department	County/ City City of Franklin
Spring(s) Industrial. Send copy of report to Regional State Water Control Office Wells and Spring(s) Other. Send copy of report to Regional State Water Control Board Office Name of Waterworks City of Franklin Owner Same Addres: P. O. Box 179 Franklin , Va. 23851 Phone (757)562-8564 Type of use: Public _X Industrial Other (Specify) If measurements are for a single-meter field reading, list wells included in field SWCB No Owner No No	City of Franklin
Wells and Spring(s) Other. Send copy of report to Regional State Water Control Board Office Name of Waterworks City of Franklin Owner_Same Address: P. O. Box 179 Franklin , Va. 23851 Phone (757)562-8564 Type of use: Public X Industrial Other (Specify) If measurements are for a single-meter field reading, list wells included in field SWCB No. Owner No. SWCB No. Owner No. SWCB No. Owner No. SWCB No. Owner No. SWCB No. Owner No. SWCB No. Owner No. SWCB No. Owner No. SWCB No. Owner No. SWCB No. Owner No. SWCB No. Owner No. SWCB No. Owner No. SWCB No. Owner No. SWCB No. Owner No. SWCB No. Owner No. SWCB No. Owner No. SWCB No. Owner No. SWCB No. Owner No. SWCB No. Owner No. Meter readings are in Gallons (gallons, 1000's of gallons, cubic feet, etc.) SWCB No. Owner No. SWCB No. Owner No. Meter Reading* Gal. Used	
Name of Waterworks City of Franklin Owner Same Addres: P. O. Box 179 Franklin , Va. 23851 Phone (757)562-8564 No. of Connections (Public) 3,500 Operation Permit Number (public) 3620350 Type of use: Public _X Industrial Other (Specify) If measurements are for a single-meter field reading, list wells included in field SWCB No Owner No SWCB No O	ter Level****
City of Franklin Owner_Same Addres: P. O. Box 179 Franklin , Va. 23851 Phone (757)562-8564 Type of use: Public _X Industrial Other (Specify) If measurements are for a single-meter field reading, list wells included in field SWCB No Owner No Owner No SWCB No Owner No SWCB No Owner No SWCB No Owner No Ow	ter Level****
City of Franklin Owner_Same Addres: P. O. Box 179 Franklin , Va. 23851 Phone (757)562-8564 Type of use: Public _X Industrial Other (Specify) If measurements are for a single-meter field reading, list wells included in field SWCB No Owner No Owner No SWCB No Owner No SWCB No Owner No SWCB No Owner No Ow	ter Level****
Signature Date 2 -1 - 2 - 2 - 2 - 2 - 2 - 2 - 2 - 2 -	ter Level****
P. O. Box 179	ter Level****
Tranklin , Va. 23851_Phone (757)562-8564 No. of Connections (Public) 3,500 Operation Permit Number (public) 3620350 Type of use: Public _X	ter Level****
Operation Permit Number (public) 3620350 Fype of use: Public X Industrial Other (Specify) f measurements are for a single-meter field reading, list wells included in field SWCB No. Owner No. SWCB No. Owner No. SWCB No. Owner No. SWCB No. Owner No. SWCB No. Owner No. Meter readings are in Gallons (gallons, 1000's of gallons, cubic feet, etc.) SWCB No. Owner No. #5 Well Last Months Reading 2,400,000 ater Level**** Date Meter Reading* Gal. Used Ward No. Meter Reading* Gal. used 16 0 17 0 18 0 18 0 0 18 18 0 0 18 18 0 0 18 18 18 18 18 18 18 18 18 18 18 18 18	ter Level****
Type of use: Public X Industrial Other (Specify) f measurements are for a single-meter field reading, list wells included in field SWCB No. Owner No. Meter readings are in Gallons (gallons, 1000's of gallons, cubic feet, etc.) SWCB No. Owner No. #5 Well Last Months Reading 2,400,000 ater Level**** Date Meter Reading* Gal. Used Ward No. Meter Reading* Gal. Used 16 0 17 0 18 0 0	ter Level****
SWCB No Owner No SWCB No Owner No SWCB No Owner No Owner No Owner No SWCB No Owner No Owner No Owner No SWCB No Owner No	ler Level****
SWCB No. Owner No. SWCB No. Owner No. SWCB No. Owner No. SWCB No. Owner No. SWCB No. Owner No. Owner No. SWCB No. Owner No. # 5 Well	ter Level****
SWCB No. Owner No. SWCB No. Owner No. SWCB No. Owner No. Owner No. Meter readings are in	ter Level****
SWCB No. Owner No. SWCB No. Owner No. SWCB No. Owner No. Owner No. Meter readings are in	ter Level****
SWCB No. Owner No. SWCB No. Owner No. SWCB No. Owner No. #5 Well Last Months Reading 2,400,000 ater Level**** Date Meter Reading* Gal. used Meter Reading* Gal. used 16 0 17 0 18 0	ter Level****
Meter readings are in	ter Level****
SWCB No. Owner No. #5 Well Last Months Reading 2,400,000 ater Level**** Date Meter Reading* Gal. Used Wa Date Meter Reading* Gal. used 16 0 1 0 17 0 0 18 0	ter Level****
SWCB No. Owner No. #5 Well Last Months Reading 2,400,000 ater Level**** Date Meter Reading* Gal. Used Wa Date Meter Reading* Gal. used 16 0 1 0 17 0 0 18 0 0	ter Level****
SWCB No. Owner No. #5 Well Last Months Reading 2,400,000 ater Level**** Date Meter Reading* Gal. Used Wa Date Meter Reading* Gal. used 16 0 17 0 17 0 18 0	ter Level****
Last Months Reading 2,400,000 ater Level**** Date Meter Reading* Gal. Used War Date Meter Reading* Gal. Used	ter Level****
Last Months Reading 2,400,000 ater Level**** Date Meter Reading* Gal. Used War Date Meter Reading* Gal. Used	ter Level****
Date Meter Reading* Gal. used 16 0 1 0 17 0 2 0 18 0	ter Level****
Date Meter Reading* Gal. used 16 0 1 0 17 0 2 0 18 0	
0 17 0 0 18 0	
0 18 0	
4 0 20 0	
5 0 21 25,000	-
6 0 22 0	
7 25,000 23 0	
8 0 24 0	
9 0 25 0	
10 0 26 0	
11 0 27 0	
	
20,000	
15 0 31 2,500,000 0	
Read meter same time each day Total Gallons Total Gallons	
** If taken, read at end of non pumping period During Month 100,000 During Quarter	100,000
	.50,000
***If taken, read at end of heavy- pumping period Total Oper.	
Tarrit taken in one well in a field enecity which in the Masth I do I I I I I I I I I I I I I I I I I	4
****If taken in one well in a field, specify which Days this Month Days this Quarter Daily Average Daily Average	4







E Form W-2 (3-80)		COMMON	IWEAL?	TH OF VIRGINIA		Year _2021	
/CB Form GW-6 (3-80)	GROUN	MONTH JAN	NUARY				
	State Department of	Quarter(1)2	3 4				
ter Source:	Public. Send copy of report to Regional State Water Control Board Office and						le One)
X Well(s)	Regional State Health Department Office Industrial. Send copy of report to Regional State Water Control Office						nty/ City
Spring(s)							Franklin
Wells and Spring(s	•)	Other. Seria Co	ppy or rep	ort to Regional State W	rater Control Board (Oπice	
me of Waterworks			Name	of Operator <u>Stepl</u>	non IVI Motoon		
City of Franklin				n/ Title <u>Utility Sup</u>		===	
ner_Same				ire Serm N.A		- - 221	
tres: P. O. Box	179			n Served (Public) 9,0		17 Line - 17 Carlot - 17 Carlo	
nklin , Va. 23851 P				nnections (Public) 3		-36	
30 30 30 30 30 30 30 30 30 30 30 30 30 3				Permit Number (publi			
e of use: Public X I	ndustrial Other		(B)	877			
easurements are for a sin	gle-meter field reading	, list wells include	ed in field				
SWCB No.			CB No	Оwne	r No		
SWCB No.			CB No	Owne	r No		
SWCB No.	Owner No	SW0	CB No	Owne	r No		
)'s of gallo	ons, cubic feet, etc.)			
ter readings are in	Gallons wner No.	_(galtons, 1000)'s of gallo	ons, cubic feet, etc.)			
	wner No.	# 6 Well	o's of gallo	ons, cubic feet, etc.) Meter Reading*	Gal. Used	Water Level*	***
CB No. Ox	wner No.	# 6 Well			Gal. Used 425,000	Water Level*	***
CB No. On t Months Reading Meter Reading*	wner No. 974,594,000	# 6 Well	Date		****	Water Level*	***
CB No. On the Month's Reading * Meter Reading*	wner No. 974,594,000 Gal. used	# 6 Well	Date 16		425,000	Water Level*	***
CB No. On the Months Reading Meter Reading*	974,594,000 Gal. used 454,000	# 6 Well	Date 16 17		425,000 492,000	Water Level*	***
CB No. On t Months Reading e Meter Reading*	974,594,000 Gal. used 454,000 459,000	# 6 Well	Date 16 17 18		425,000 492,000 541,000	Water Level*	***
CB No. Over the Month's Reading * Meter Reading * 2 3	974,594,000 Gal. used 454,000 459,000 415,000	# 6 Well	Date 16 17 18 19		425,000 492,000 541,000 322,000 389,000	Water Level*	***
CB No. Over the Months Reading to the Meter Reading	974,594,000 Gal. used 454,000 459,000 415,000 394,000	# 6 Well	Date 16 17 18 19 20		425,000 492,000 541,000 322,000	Water Level*	***
t Months Reading Meter Reading* Meter Reading*	974,594,000 Gal. used 454,000 459,000 415,000 394,000 418,000	# 6 Well	Date 16 17 18 19 20 21		425,000 492,000 541,000 322,000 389,000 421,000	Water Level*	***
CB No. On the Month's Reading* Meter Reading* B	974,594,000 Gal. used 454,000 459,000 415,000 394,000 418,000 434,000	# 6 Well	Date 16 17 18 19 20 21		425,000 492,000 541,000 322,000 389,000 421,000 429,000	Water Level*	***
CB No. Over the Month's Reading to Meter Reading to the Control of	974,594,000 Gal. used 454,000 459,000 415,000 394,000 418,000 434,000 394,000	# 6 Well	Date 16 17 18 19 20 21 22 23		425,000 492,000 541,000 322,000 389,000 421,000 429,000 417,000 445,000	Water Level*	
CB No. On the Months Reading* Meter Reading*	974,594,000 Gal. used 454,000 459,000 415,000 394,000 418,000 434,000 394,000 394,000	# 6 Well	Date 16 17 18 19 20 21 22 23 24		425,000 492,000 541,000 322,000 389,000 421,000 429,000 417,000 445,000 430,000	Water Level*	***
CB No. Ox t Months Reading e Meter Reading* 1 2 3 4 5 6 7 8 9 0	974,594,000 Gal. used 454,000 459,000 415,000 394,000 418,000 434,000 394,000 358,000 441,000	# 6 Well	Date 16 17 18 19 20 21 22 23 24 25		425,000 492,000 541,000 322,000 389,000 421,000 429,000 417,000 445,000 430,000 397,000	Water Level*	
/CB No. On	974,594,000 Gal. used 454,000 459,000 415,000 394,000 418,000 434,000 394,000 358,000 441,000 527,000	# 6 Well	Date 16 17 18 19 20 21 22 23 24 25 26 27		425,000 492,000 541,000 322,000 389,000 421,000 429,000 417,000 445,000 430,000 397,000 598,000	Water Level*	
Months Reading Meter Reading*	974,594,000 Gal. used 454,000 459,000 415,000 394,000 418,000 394,000 358,000 441,000 527,000 450,000 376,000	# 6 Well	Date 16 17 18 19 20 21 22 23 24 25 26 27 28		425,000 492,000 541,000 322,000 389,000 421,000 429,000 417,000 445,000 430,000 397,000 598,000 453,000	Water Level*	
Months Reading Meter Reading* 1 2 3 4 5 6 7 8 9 0 1	974,594,000 Gal. used 454,000 459,000 415,000 394,000 418,000 394,000 394,000 358,000 441,000 527,000 450,000 376,000 300,000	# 6 Well	Date 16 17 18 19 20 21 22 23 24 25 26 27 28 29		425,000 492,000 541,000 322,000 389,000 421,000 429,000 417,000 445,000 430,000 397,000 598,000 453,000 357,000	Water Level*	
CB No. On the Months Reading Meter Reading* CB No. On the Months Reading Meter Reading Meter Reading* CB No. On the Months Reading Meter	974,594,000 Gal. used 454,000 459,000 415,000 394,000 418,000 394,000 358,000 441,000 527,000 450,000 376,000	# 6 Well	Date 16 17 18 19 20 21 22 23 24 25 26 27 28		425,000 492,000 541,000 322,000 389,000 421,000 429,000 417,000 445,000 430,000 397,000 598,000 453,000 357,000 620,000	Water Level*	



***If taken, read at end of heavy- pumping period
****If taken in one well in a field, specify which

Well - PRETLOW

Total Gallons
During Month
Total Oper.

Total Oper. Days this Month Daily Average During Month Total Gallons
During Quarter
Total Oper.
Days this Quarter
Daily Average
During Quarter

13,626,000 31 439,548.39







VOE F	orm W-2 (3-80)				TH OF VIRGINIA			2021	
SWCB	Form GW-6 (3-80)	GROUND	WATER P	PUMPAGE AND USE REPORT				MONTH JANUARY	
		State Department of I	Health and St	ate Water	Control Board		Quarter 1 2 3 4		
Water S		Public. Send copy of re	eport to Region	nal State V	Vater Control Board Off	ice <u>and</u>		(Circle One)	
X	_ Well(s)	l(s) Regional State Health Department Office						County/ City	
<u> </u>	Spring(s)	Industrial. Send copy of	of report to Reg	gional State	e Water Control Office			City of Franklin	
	Wells and Spring(s	3)	Other. Send c	opy of rep	ort to Regional State W	ater Control Board (Office		
221	2020			KI					
	f Waterworks				of Operator Step		-		
	of Franklin				n/ Title <u>Utility Sup</u>		2 - 1		
	Same	170		1 1 1 1 1 1 1 1 1 1 1 1 1 1 1 1 1 1 1 1	re steeling w. was				
	P. O. Box		2.4		n Served (Public) 9,				
racik	III , Va. <u>2303 I</u> P	hone <u>(757)562-856</u>	/1		nnections (Public) <u>3</u> Permit Number (publi	V 2 2000			
Type of	use Public Y I	ndustrial Other ((Specify)	Operation	r Famili Munice: (buoi	3020330			
		gle-meter field reading,	1 60 50	ded in field	()				
ıı III O dŞ	dicitionits ale lot a SIII	Are-morer more reading,	not wend micidi	TOTAL HEAD	N				
S	VCB No.	Owner No	SW	/CB No	Owne	r No			
		Owner No.			Owne				
	ACT - ILLANDA II ACCOMINA I ACCOMINA ACCOMINA ACCOMINA ACCOMINA ACCOMINA ACCOMINA ACCOMINA ACCOMINA ACCOMINA A	Owner No.		STOCKHOOL NOT IN STOCKHOOL	The state of the s				
				_					
Vleter r	eadings are in	Gallons				. 10.			
		Gallons							
SWCB		Gallons wner No.	_(gallons, 100	00's of gallo		Gal. Used	Wate	r Level****	
SWCB Last	No. O	Gallons wner No.	_(gallons, 100	00's of gallo	ons, cubic feet, etc.)		Wate	r Level****	
SWCB Last	No. O	Gallons wner No. 196,682,000	_(gallons, 100	00's of gallo	ons, cubic feet, etc.)	Gal. Used	Wate	r Level****	
SWCB Last Date	No. O	Gallons wner No. 196,682,000 Gal. used	_(gallons, 100	Date	ons, cubic feet, etc.)	Gal. Used 173,000	Wate	r Level****	
SWCB Last Date	No. O	Gallons wner No. 196,682,000 Gal. used 352,000	_(gallons, 100	Date 16	ons, cubic feet, etc.)	Gal. Used 173,000 332,000	Wate	r Level****	
SWCB Last Date	No. O	Gallons wner No. 196,682,000 Gal. used 352,000 360,000	_(gallons, 100	Date 16 17 18	ons, cubic feet, etc.)	Gal. Used 173,000 332,000 396,000	Wate	r Level****	
SWCB Lest Date	No. O	Gallons wner No. 196,682,000 Gal. used 352,000 360,000 247,000	_(gallons, 100	Date 16 17 18	ons, cubic feet, etc.)	Gal. Used 173,000 332,000 396,000 254,000	Wate	r Level****	
SWCB Last Date 3 4	No. O	Gallons 196,682,000 Gal. used 352,000 360,000 247,000 463,000	_(gallons, 100	Date 16 17 18 19	ons, cubic feet, etc.)	Gal. Used 173,000 332,000 396,000 254,000 323,000	Wate	r Level****	
SWCB Last Date 1 3 4 5	No. O	Gallons wner No. 196,682,000 Gal. used 352,000 360,000 247,000 463,000 387,000 353,000	_(gallons, 100	Date 16 17 18 19 20 21	ons, cubic feet, etc.)	Gal. Used 173,000 332,000 396,000 254,000 323,000 325,000	Wate	r Level****	
SWCB Last Date 3 4 5	No. O	Gallons 196,682,000 Gal. used 352,000 360,000 247,000 463,000 387,000 353,000 370,000	_(gallons, 100	Date 16 17 18 19 20 21	ons, cubic feet, etc.)	Gal. Used 173,000 332,000 396,000 254,000 323,000 325,000 326,000 321,000	Wate	r Level****	
SWCB Last Date 3 4 5 6 7	No. O	Gallons weet No. 196,682,000 Gal. used 352,000 360,000 247,000 463,000 387,000 353,000 370,000 386,000	_(gallons, 100	Date 16 17 18 19 20 21 22 23 24	ons, cubic feet, etc.)	Gal. Used 173,000 332,000 396,000 254,000 323,000 325,000 326,000 321,000 401,000	Wate	r Level****	
SWCB Last Date 3 4 5 6 7 8 9	No. O	Gallons wner No. 196,682,000 Gal. used 352,000 360,000 247,000 463,000 387,000 353,000 370,000 386,000 323,000	_(gallons, 100	Date 16 17 18 19 20 21 22 23 24 25	ons, cubic feet, etc.)	Gal. Used 173,000 332,000 396,000 254,000 325,000 326,000 321,000 401,000 386,000	Wate	r Level****	
SWCB Last Date 3 4 5 6 7 8 9 10	No. O	Gallons 196,682,000 Gal. used 352,000 360,000 247,000 463,000 387,000 370,000 386,000 323,000 379,000	_(gallons, 100	Date 16 17 18 19 20 21 22 23 24 25 26	ons, cubic feet, etc.)	Gal. Used 173,000 332,000 396,000 254,000 325,000 326,000 321,000 401,000 386,000 265,000	Wate	r Level****	
SWCB Last Date 3 4 5 6 7 8 9 10	No. O	Gallons weet No. 196,682,000 Gal. used 352,000 360,000 247,000 463,000 387,000 370,000 386,000 323,000 379,000 411,000	_(gallons, 100	Date 16 17 18 19 20 21 22 23 24 25 26 27	ons, cubic feet, etc.)	Gal. Used 173,000 332,000 396,000 254,000 323,000 325,000 326,000 401,000 386,000 265,000 377,000	Wate	r Level****	
SWCB Last Date 3 4 5 6 7 8 9 10 11	No. O	Gallons wner No. 196,682,000 Gal. used 352,000 360,000 247,000 463,000 387,000 353,000 370,000 323,000 379,000 411,000 370,000	_(gallons, 100	Date 16 17 18 19 20 21 22 23 24 25 26 27 28	ons, cubic feet, etc.)	Gal. Used 173,000 332,000 396,000 254,000 325,000 326,000 321,000 401,000 386,000 265,000 377,000 246,000	Wate	r Level****	
SWCB Last Date 3 4 5 6 7 8 9 10 11 12 13	No. O	Gallons where No. 196,682,000 Gal. used 352,000 360,000 247,000 463,000 387,000 370,000 386,000 379,000 411,000 370,000 380,000	_(gallons, 100	Date 16 17 18 19 20 21 22 23 24 25 26 27 28 29	ons, cubic feet, etc.)	Gal. Used 173,000 332,000 396,000 254,000 325,000 326,000 321,000 401,000 386,000 265,000 377,000 246,000 305,000	Wate	r Level****	
SWCB Last Date 3 4 5 6 7 8 9 10 11	No. O	Gallons wner No. 196,682,000 Gal. used 352,000 360,000 247,000 463,000 387,000 353,000 370,000 323,000 379,000 411,000 370,000	_(gallons, 100	Date 16 17 18 19 20 21 22 23 24 25 26 27 28	ons, cubic feet, etc.)	Gal. Used 173,000 332,000 396,000 254,000 323,000 325,000 326,000 401,000 386,000 265,000 377,000 246,000 305,000 471,000	Wate	r Level****	

Total Gallons

During Month

Days this Month

Daily Average

During Month

Total Oper.

* Read meter same time each day

Well - HUNTERDALE #7

** If taken, read at end of non pumping period

****If taken in one well in a field, specify which

***If taken, read at end of heavy- pumping period



Total Gallons

During Quarter

Days this Quarter

Daily Average

During Quarter

Total Oper.

10,698,000

31

345,096.77







10,698,000

31

345,096.77



 Year:
 2021

 Month:
 JANUARY

Virginia Department of Health Office of Drinking Water Monthly Disinfection Monitoring Report

PWSID: 3620350 Waterworks: City of Franklin

Monitoring Location: Pretlow Entry Point (EP006) Required Residual: 0.3 mg/L

Date	Time	Gallons	Entry Point	Distribution	Chlorine Tank
		Hypochlorite	Residual(mg/L	Residual (mg/L)	Gals
1	10:48	4.52 gpd	1.03	0.61	400 gals
2	12:01	4.52 gpd	1.05	0.66	
3	8:48	4.52 gpd	1.04	0.59	
4	10:24	4.52 gpd	1.07	0.61	
5	8:19	4.52 gpd	1.01	0.63	
6	10:09	4.52 gpd	0.99	0.68	
7	8:01	4.52 gpd	1.10	0.62	
8	8:01	4.52 gpd	1.01	0.68	
9	9:32	4.52 gpd	1.04	0.69	
10	10:32	4.52 gpd	1.06	0.62	
11	8:23	4.52 gpd	0.98	0.63	
12	7:58	4.52 gpd	0.95	0.63	
13	8:01	4.52 gpd	0.93	0.68	
14	8:18	4.52 gpd	1.02	0.65	
15	7:58	4.52 gpd	0.93	0.64	
16	9:00	4.52 gpd	0.95	0.62	
17	9:56	4.52 gpd	0.98	0.65	
18	12:20	4.52 gpd	1.04	0.64	
19	8:07	4.52 gpd	0.95	0.62	
20	8:06	4.52 gpd	1.03	0.61	
21	8:14	4.52 gpd	0.96	0.61	
22	8:03	4.52 gpd	0.94	0.61	
23	9:15	4.52 gpd	1.06	0.69	1
24	9:55	4.52 gpd	0.94	0.63	
25	8:38	4.52 gpd	1.09	0.62	
26	7:48	4.52 gpd	1.10	0.63	
27	7:59	4.52 gpd	1.03	0.69	
28	7:58	4.52 gpd	1.06	0.68	
29	8:21	4.52 gpd	1.10	0.71	
30	13:07	4.52 gpd	1.03	0.72	
31	12:36	4.52 gpd	1.05	0.73	260 gals

Chlorine Compound Used: Sodium Hypochlorite Liquid 12.5 %

^{**} Indicate the dates the chlorine coumpound was replinished and any operational changes/issues.



Year: 2021 Month: JANUARY

Virginia Department of Health Office of Drinking Water Monthly Disinfection Monitoring Report

PWSID: 3620350 Waterworks: City of Franklin

Monitoring Location: <u>Hunterdale Entry Point (EP007)</u> Required Residual: 0.3 mg/L

Date	Time	Gallons	Entry Point	Distribution	Chlorine Tank
		Hypochlorite	Residual(mg/L	Residual (mg/L)	Gals
1	11:53	3.23 gpd	1.00	0.67	360 gals
2	13:00	3.23 gpd	0.99	0.69	
3	9:53	3.23 gpd	0.91	0.66	
4	11:20	3.23 gpd	0.94	0.70	
5	10:58	3.23 gpd	1.01	0.66	
6	11:52	3.23 gpd	1.03	0.69	
7	10:28	3.23 gpd	1.01	0.66	
8	11:17	3.23 gpd	0.98	0.69	
9	10:04	3.23 gpd	0.97	0.69	
10	11:19	3.23 gpd	1.01	0.70	
11	10:53	3.23 gpd	0.98	0.70	
12	11:21	3.23 gpd	0.97	0.69	
13	10:28	3.23 gpd	0.99	0.69	
14	10:38	3.23 gpd	1.03	0.69	
15	11:15	3.23 gpd	0.96	0.70	
16	10:07	3.23 gpd	0.97	0.67	
17	10:58	3.23 gpd	0.99	0.67	
18	11:47	3.23 gpd	0.93	0.67	
19	11:16	3.23 gpd	0.99	0.73	
20	11:20	3.23 gpd	1.07	0.73	T
21	11:20	3.23 gpd	1.01	0.71	
22	11:21	3.23 gpd	1.00	0.73	***
23	10:05	3.23 gpd	0.98	0.72	
24	11:07	3.23 gpd	0.97	0.71	
25	11:12	3.23 gpd	0.98	0.70	
26	11:00	3.23 gpd	1.00	0.70	1
27	11:43	3.23 gpd	0.97	0.68	
28	11:37	3.23 gpd	0.97	0.69	1
29	11:16	3.23 gpd	0.93	0.69	
30	14:08	3.23 gpd	0.93	0.70	1
31	13:32	3.23 gpd	0.95	0.63	260 gals

Chlorine Compound Used: Sodium Hypochlorite Liquid 12.5 %

^{**} Indicate the dates the chlorine coumpound was replinished and any operational changes/issues.

Month of:	Jan-21		
		Ra	in:
1	7269332	187669	1.00
2	7418820	149488	0.40
3	7594897	176077	0.90
4	7788022	193125	0.10
5	7905936	117914	0.00
6	8013135	107199	0.00
7	8107459	94324	0.00
8	8200823	93364	0.00
9	8300796	99973	0.10
10	8406150	105354	0.00
11	8507624	101474	0.00
12	8601682	94058	0.00
13	8706744	105062	0.00
14	8801962	95218	0.00
15	8885044	83082	0.00
16	8986604	101560	0.50
17	9083976	97372	0.10
18	9177048	93072	0.00
19	9275050	98002	0.00
20	9374042	98992	0.00
21	9462860	88818	0.00
22	9543688	80828	0.00
23	9624082	80394	0.00
24	9707222	83140	0.00
25	9789056	81834	0.00
26	9996850	207794	1.80
27	10202614	205764	0.10
28	10324394	121780	0.10
29	10451162	126768	0.00

30	10566274	115112	0.00		
31	10675750	109476	0.00		
Total		3,594,087	5.10		

Isle of Wight County

Flow Report and Rain Fall

Last Reading Prior Month 7081663

COURTLAND WASTEWATER TREATMENT PLANT FLOW DATA CHART EDGEHILL PUMP STATION

YEAR: 2021 MONTH: January

DATE	DAY	OPERATOR	TIME	METER READING	GALLONS PUMPED	
1,\ 1	mary	PO	0853	6499720	95,810	
9 2	Scul	PD	1100	6595530	112590	1
1,6 3	Sun	PP	1116	6708120	101,630	
4	Mon	CC	100	6809750	43866	1
5	Tues	a	1052	10853610	31,960	
6	Wed.	PO	0835	1385570	30,700	
7	Thur	TC	8:29	4916270	31780	
.i 8	Fr:	CL	1000	6948650	28770	
9 .	SAT	TC	10:50	6976820	29,060	1
10	SUN	CL	1100	7005880	20,680	
11	Iron	PP	930	7026560	23,140	
12	TUES	Te	9:17	7049700	23670	
13	WeD	TC	10138	7073370	21,650	
14	Thur	M3	9:30	7095020	21,750	
.7 15	Friday	PD	947	7114770	38.050	1
16	Sat.	PD	1:45	7154820	24 490	
17	Sur	MB	10:35	7179310	30,730	
18	MON	TC	2:16	7210040	19,310	1
19	Tues	a	1020	7279350	23,680	
20	wed	20	11.00	7253030	21740	
21	Thus	a	930	7274770	21,010	1
22	FRI	Tc	10:28	7295780	30,170	
23	SAT	1 ((10 45			1
24	SUN	TC	10:02	731 7936	21710	
33 25	Mon	MS	11:46	7356 360	130,610	127
. 1 26	Tues	(1040	7483970		
27	Web	TC	10:32	1.100110	1.10,55	1
28	Thur	ρ_{ϱ}	144	7424200	49 920	1
29	FR	mB	11:09	7674120	2740	
3 30	SAT	PP	70.20.7	7711530	31630	1
31	SUN	MB	11:40	7743/60	94 977	
TOTALS			1. 70	1/13/60	1338410	1
AVERAGE					1278-110	-

monday Feb 1,2021 7838130